## **AGENDA**

REGULAR CITY COUNCIL MEETING
CITY HALL – COUNCIL CHAMBER
313 COURT STREET
MARCH 28, 2022
5:30 p.m.

## **ALSO AVAILABLE**

### VIA ZOOM

https://us06web.zoom.us/j/88147760127?pwd=bzF6UVBBS0EvaDIxTEVyRngrbExmQT09

Meeting ID: 881 4776 0127 Passcode: 007612

> Dial by your location +1 253 215 8782 +1 346 248 7799

- 1. CALL TO ORDER
- 2. ROLL CALL OF COUNCIL
- 3. PLEDGE OF ALLEGIANCE
- 4. APPROVAL OF AGENDA
- 5. PRESENTATIONS/PROCLAMATIONS
  - A. Art Committee Report Scott Stephenson, The Dalles Art Center
  - B. Northern Wasco County Parks and Recreation Sorosis Park Update Scott Baker
  - C. Employee Recognition Awards
- 6. AUDIENCE PARTICIPATION

During this portion of the meeting, anyone may speak on any subject which does not later appear on the agenda. Five minutes per person will be allowed. If a response by the City is requested, the speaker will be referred to the City Manager for further action. The issue may appear on a future meeting agenda for City Council consideration.

#### CITY OF THE DALLES

"By working together, we will provide services that enhance the vitality of The Dalles."

- 7. CITY MANAGER REPORT
- 8. CITY COUNCIL REPORTS
- 9. CONSENT AGENDA

Items of a routine and non-controversial nature are placed on the Consent Agenda to allow the City Council to spend its time and energy on the important items and issues. Any Councilor may request an item be "pulled" from the Consent Agenda and be considered separately. Items pulled from the Consent Agenda will be placed on the Agenda at the end of the "Action Items" section.

A. Approval of the March 14, 2022 Regular City Council Meeting Minutes

#### 10. ACTION ITEMS

A. Resolution No. 22-009 Authorizing Transfers of Budgeted Amounts Between Categories of Various Funds of The City of The Dalles Adopted Budget, Making Appropriations and Authorizing Expenditures for the Fiscal Year Ending June 30, 2022

#### 11. DISCUSSION ITEMS

- A. Draft Stream Corridor Overlay Code Amendments
- B. Discussion of Upcoming Comprehensive Plan Amendment: Updates to Goal 9 Policies and Commercial/Industrial Buildable Lands Analysis

#### 12. ADJOURNMENT

This meeting conducted VIA Zoom

Prepared by/ Izetta Grossman, CMC City Clerk

## CITY of THE DALLES



313 COURT STREET THE DALLES, OREGON 97058

> (541) 296-5481 FAX (541) 296-6906

## **AGENDA STAFF REPORT**

**AGENDA LOCATION:** Item #9 A

MEETING DATE: March 28, 2022

**TO:** Honorable Mayor and City Council

**FROM:** Izetta Grossman, CMC, City Clerk

**ISSUE:** Approving items on the Consent Agenda and authorizing City staff

to sign contract documents.

A. <u>ITEM</u>: Approval of the March 14, 2022 Regular City Council Meeting Minutes.

## **BUDGET IMPLICATIONS**: None.

**SYNOPSIS**: The minutes of the March 14, 2022 Regular City Council meeting have been prepared and are submitted for review and approval.

**RECOMMENDATION**: That City Council review and approve the minutes of the March 14, 2022 Regular City Council meeting minutes.

Consent Agenda Page 1 of 1

#### **MINUTES**

# CITY COUNCIL MEETNG MARCH 14, 2022 5:30 p.m.

## VIA ZOOM LIVESTREAM VIA City website

**PRESIDING:** Mayor Richard Mays

**COUNCIL PRESENT:** Darcy Long, Tim McGlothlin, Rod Runyon, Scott Randall, Dan

Richardson

**COUNCIL ABSENT**: None

**STAFF PRESENT:** City Manager Julie Krueger, Legal Counsel Jonathan Kara, City

Clerk Izetta Grossman, Human Resource Director Daniel Hunter,

Finance Director Angie Wilson, Community Development

Director Alice Cannon, Public Works Director Dave Anderson,

Police Chief Tom Worthy

## **CALL TO ORDER**

The meeting was called to order by Mayor Mays at 5:31 p.m.

## **ROLL CALL OF COUNCIL**

Roll Call was conducted by City Clerk Grossman. All Councilors present.

## **PLEDGE OF ALLEGIANCE**

Mayor Mays asked Councilor Richardson to lead the Pledge of Allegiance.

Councilor Richardson invited the audience to join in the Pledge of Allegiance.

## **APPROVAL OF AGENDA**

Mayor Mays noted a supplement agenda had been sent out, adding a Red Cross Month Proclamation and an additional Executive Session regarding labor negotiations. It was moved by Randall and seconded by Long to approve the agenda as amended. The motion carried 5 to 0; Long, Randall, McGlothlin, Richardson, Runyon voting in favor; none opposed.

## PRESENTATIONS PROCLAMATIONS

Columbia Gorge Regional Airport Update

Airport Manager Jeff Renard reviewed the update (attached).

Richardson asked Renard to identify the top three priorities. Renard said

- 1. T-Hangar development
- 2. Equipment Update
- 3. Grounds Maintenance

#### **Red Cross Month Proclamation**

Mayor Mays read the proclamation declaring March Red Cross Month.

#### **AUDIENCE PARTICIPATION**

Jennifer Dewey, 383 Summit Ridge asked that the Council look into solutions to the vandalism issues in The Dalles. She said in the past two years the dealership at 2400 West 6<sup>th</sup> Street there had been 52 calls to the Police Department. She said the Police Department was doing all they could.

Dewey said the City seems focused on beautification, however, if you drive down I84 it looks terrible.

Marilyn Arthur spoke in favor of the Navigation Center development to assist the homeless. (see attached)

Shelly Campbell, 419 7<sup>th</sup> Street, representing North Central Public Health District spoke in favor of the Navigation Center. She said this winter with COVID and the snow storms brought to light the need for a Navigation Center and temporary housing.

Marilyn Roth, Faith Community Representative asked the Council to support the Navigation Center.

Max Janasik, One Community Event spoke in favor of the Navigation Center. (see attached)

Martin Campo-Davis, Oregon Human Development, 1309 Montello Hood River, Oregon spoke in favor of the Navigation Center and said they would have a presence there.

Colleen Ballin, 1015 Lincoln Street, St. Vincent de Paul board spoke in favor of the Navigation Center.

Kristen Lillvik spoke in favor of the Navigation Center. She thanked the Mayor for the Proclamation for Red Cross month.

Jennifer Dewey said she was in favor of the Navigation Center; however, she was concerned about the location up against business's that have outside storage. She said she felt the neighboring businesses should have been included in the discussion.

Forest Ercole, 2604 West 13<sup>th</sup> said he was encouraged by the development of the Navigation Center.

## **CITY MANAGER REPORT**

City Manager Julie Krueger asked for consensus of the Council to waive application and Historic Landmark Commission fees for the Pocket Park being developed in the parking lot of the old JC Penney building.

It was the consensus of the Council to waive the fees.

### **CITY COUNCIL REPORTS**

Councilor Randall reported:
Historic Landmarks Commission
Governmental Affairs
Council Executive Session
Career Job Fair in Redmond with Columbia Gorge Community College
Main Street Event
Ribbon Cutting for House of Ala Mode
Town Hall Visioning
Mayor

Councilor Runyon reported:

The Dalles Visioning
Main Street Mardi Gras
Kenny LaPoint Director of MCCAC
MC Veterans Memorial Committee
CG Veterans Museum

Councilor Long reported:

Urban Renewal Agency meeting tomorrow – encouraged attendance
2040 Visioning Town Hall
Will often A City Manager Condidate Recention Wednesday and Interviews on Thursday

Will attend City Manager Candidate Reception Wednesday and Interviews on Thursday.

Councilor McGlothlin reported:

2040 Visioning Town Hall

Main Street Event

Mid-Columbia Medical Center CEO Dennis Knox

Chuck Covert and Brian Jarvo (marketing property next to airport)

Strategic Investment Program meeting

Airport

Urban Renewal Meeting

Will be going to Washington D.C with Community Outreach Team March 26-31

Mayor Mays reported:

**Economic Development Meeting** 

Ribbon Cutting House of Ala Mode

Hazardous Waste Meeting – need a city representative for the committee

Will attend City Manager Candidate Reception Wednesday and Interviews on Thursday

Strategic Investment Program meeting

Mayor of Hood River

Mayor Mays reported that in person City Public Meetings would resume at the March 28<sup>th</sup> City Council Meeting. He said zoom would always remain an option.

## **CONSENT AGENDA**

It was moved by Long and seconded by McGlothlin to approve the Consent Agenda as presented. The motion carried 5 to 0, Long, McGlothlin, Randall, Runyon, Richardson voting in favor; none opposed.

Items approved on the consent agenda were: 1) The minutes of the February 14, 2022 Regular

City Council Meeting. 2) Approval of Resolution No. 008 Concurring with the Mayor's Appointments to the Planning Commission, Historic Landmarks Commission, City of The Dalles Budget Committee and the Urban Renewal Agency Board. 3) Approval of refund of Appeal Fee to Ken Whiteman.

## **PUBLIC HEARING**

Resolution No. 22-006 Authorizing the Formation of a Reimbursement District for the East 17th Street Sanitary Sewer Main Project

Mayor Mays reviewed the process of the Public Hearing.

Mayor Mays opened the Public Hearing.

Public Works Director Dave Anderson reviewed the staff report.

Mayor Mays asked if anyone wanted to speak on the formation of a reimbursement district for the 17<sup>th</sup> Street Sanitary Sewer Main Project.

Linda Halcomb, 2543 East 18<sup>th</sup> Street, said she didn't see a need to pay for it, as her septic system works just fine.

Anderson said she would only pay if/when she connected to the City sewer system in the next 15 years.

Runyon asked if it was a lump sum payment.

Anderson said it was a lump sum payment. He said there could be a possibility for a payment plan being developed with the Finance Department.

Mayor Mays closed the Public Hearing.

It was moved by McGlothlin and seconded by Richardson to adopt Resolution No. 22-006 Authorizing the Formation of a Reimbursement District for the East 17th Street Sanitary Sewer Main Project and Setting an Effective Date. The motion carried 5 to 0, McGlothlin, Richardson, Runyon, Long, Randall voting in favor; none opposed.

## **EXECUTIVE SESSION**

In accordance with ORS 192.660(2)(h) to consult with counsel concerning the legal rights and duties of a public body with regard to current litigation or litigation likely to be filed.

Mayor Mays recessed Open Session at 6:23 p.m.

Mayor Mays reconvene Open Session at 7:12 p.m.

Being no further business, the Submitted by/		
Izetta Grossman, CMC City Clerk		
	SIGNED:	Richard A. Mays, Mayor
	ATTEST:	Izetta Grossman, CMC City Clerk



## 2022 Airport Vision Results

Rank	Project
9th	Fuel Island Realignment
14th	Modern Aesthetically Pleasing Facilities
3rd	Grounds Maintenance
20th	NE Corner Development
	Increased Use of Closed Runway (Heliport,
17th	Taxilane, etc.)
6th	Fire Base Operations
10th	Master Plan Update (2025)
12th	Topographic Map with Utility Locations
Done	Development Proposal Criteria and Guidelines
21st	Well Development as Revenue Stream
1st	T-Hangar Development
7th	Lease Terms (Standards, Flexibility)
4th	Fencing
19th	Office Space (temp)
2nd	Equipment (update)
8th	Water System at Terminal Location
13th	Develop conceptual building development map
18th	Onsite residence
17th	Jet Center concepts and drawings
16th	Elected Owners Educations
16th	Runway Lighting Upgrades
5th	Funding Sources Expansion List
11th	Management Relationship
22nd	Runway Extension (Webster Orchard Agreement)





## **North Apron Project**

The north apron project has been completed except for some painting and crack seal on the new helo pads. We were able to make use of the remaining funds in the grant and had 3 concrete helicopter pads poured in conjunction with the airplane tie downs. Last summer in the heat we had Huey helicopters here for the fire watch and they were causing damage to the black top. The grant should be closed out in this budget year with no carry over.

## **Fuel Farm Enhancements**

We finished the 24,000 gallon fuel farm installation and have it full of fuel. This does a great service to our airport when the military calls and asks if we can fuel 22 helicopters in an afternoon. I love being able to say yes!! We need to plan for an additional 25-50,000 gallons as we develop our next Master Plan.

## **Fuel Sales Records**

TacAero, the FBO at the airport, has been able to boast about the record number of gallons they have been able to sell each month. (It would not have been possible without the extra capacity.) The City receives .07 cent per gallon as a fuel flowage fee. As we have transient fire aircraft come in with their own fuel trucks, the airport charges them a .10 fuel flowage fee in addition to the daily ramp fees.

## Full time employment at the airport

TacAero has 14 full time employees with another full time instructor coming in June. They also have 2 part time employees.

Life Flight ?
WyEast wildland fire crew
Dan Shaw / Delta Sierra Aviation 1 FT and 2-3 parttime
Scott Gifford 1 FT

## Fire assets staged at the airport this summer

We will have multiple types of aircraft this year. It is too soon in the season to have anything definitive beyond at least 2 Fire Boss airplanes from Coastal Air Strike and 1 Huey helicopter from Washington Dept. of Natural Resources. As we get closer the USFS will assign a few "surge" aircraft to our airport.

## Status of grant application for Flex building for CGCC

I will be sending a letter to the FAA to let them know that the airport and CGCC are working with the EDA for a grant for a new training facility and the infrastructure improvements to the business park.





## Visioning meeting

The airport Board and a few stakeholders in the airport had a vision meeting to discuss and set a course as to what we each feel are the most important needs for the improvement of the airport. The top 10 are as follows.

- 1. Grounds Maintenance
- 2. T Hangar Development
- 3. Equipment Update
- 4. Fencing
- 5. Funding Sources Expansion List
- 6. Fire Base Operations
- 7. Lease Terms / Standards
- 8. Water System at terminal building development
- 9. Fuel island realignment
- 10. Master Plan update

## Abandoned runway rental

The closed runway has been booked for a good portion of the summer weekends, Team Oregon Motorcycle training and Northwest Auto Association and Gresham Police Dept. are the primary users. We will continue to use it for the fire season aircraft as they are dispatched to our region. As we develop the business park we will ultimately lose this piece of asphalt and all associated revenue, yet gain building rentals and land lease revenue.

## **Hazard Mitigation Funding Opportunity**

I have submitted a letter of intent to the Oregon Office of Emergency Management with 3 different projects for our airport.

- Emergency Generator for Runway lights and fuel
- 2. Fuel Farm Earthquake mitigation
- 3. Terminal Building water system (Fire hydrants and buildings)

From: <u>Marilyn Arthur</u>
To: <u>Izetta F. Grossman</u>

**Subject:** Fwd: Navigation Center Advocacy **Date:** Monday, March 14, 2022 5:18:13 PM

Hi Ms Grossman. I just saw to send this to you.

thanks.

Marilyn

----- Forwarded message -----

From: Marilyn Arthur < marthur 1946@gmail.com >

Date: Mon, Mar 14, 2022 at 2:49 PM Subject: Navigation Center Advocacy

To: Rich Mays <<u>rmays623@msn.com</u>>, Rod Runyon <<u>rrunyon@ci.the-dalles.or.us</u>>, Darcy

Long-Curtiss <<u>dlong-curtiss@ci.the-dalles.or.us</u>>, <<u>drichardson@c.i.the-dalles.or.us</u>>,

< srandall@c.i.the-dalles.or.us>, < timcclothlin@c.i.the-dalles.or.us>

Cc: Brian Tuck < <u>Aloha.tuck@gmail.com</u>>

Dear Mr. Mayor and City Council

My name is Marilyn Arthur. My husband Joe Barcott and I have lived at 1820 E 16<sup>th</sup> St. since 2016. We support the Mid-Columbia Community Action Council Navigation Center. For 6 years we have been involved in trying to help houselessness in various ways. I served on the The Dalles Housing Coalition helping to put on 3 Community Connect events for the homeless. From 2017 - 2020 we volunteered at the Warming Shelter and this year volunteered for the Point in Time Count. Through these involvements we have seen first hand the houselessness issues including mental health and weather and the frustrations in addressing them. Now under the direction of Kenny La Point we have the Navigation Center giving us hope to solve these problems in a comprehensive way. How can I look a freezing cold anxious woman in the eye during a Point in Time Count interview and not want something better for her? By helping her we help everyone resulting in a feeling of pride in our community. Thank you in advance for your support.

Marilyn Arthur

503-504-7097



849 Pacific Avenue Hood River, Oregon 97031

Main: 541-386-6380

1040 Webber Street The Dalles, Oregon 97058

www.onecommunityhealth.org

March 16, 2022

**Dear Wasco County Commissioners:** 

On behalf of One Community Health, I am writing this letter in support of the proposed Mid-Columbia Community Action Council Navigation Center at 2505 W. 7<sup>th</sup> St. The Dalles, OR 97058.

One Community Health (OCH) is a nonprofit, Federally Qualified Health Center founded in 1986, with locations in The Dalles and Hood River, Ore. Formerly known as La Clínica del Cariño Family Health Care Center, Inc.

OCH currently provides medical, dental, and behavioral health services to more than 16,000 patients in the Gorge in addition to educational programs and support that reflect its integrated approach to health and wellbeing.

One Community Health has begun the process of providing medical services to residents of The Dalles Pallet Shelter. We have also enrolled these patients in the Oregon Health Plan so that they have insurance to seek the care they need. However, we know we are not reaching everyone who is in desperate need of health care and mental health support. The Navigation Center will be a much-needed permanent physical location where we can provide onsite medical care to those who are unable to travel to doctor or behavioral health appointments. In addition, access to appropriate medical and behavioral health care helps keep houseless patients out of the emergency room.

Working together with Bridges to Health, Center for Living, Columbia Gorge Health Council, Mid-Columbia Housing Authority, and Worksource Oregon we can help make a difference for those in our community who are lacking the resources to sustain a meaningful life in Wasco County. We have great diversity in Wasco County with our Latinx and Native communities and being able to bring the cultural resources to one location with The Next Door, Nch'l Wana Housing, and Oregon Human Development Corporation will help our community members access all the resources available.

One Community Health currently provides care for a minimum of 190 houseless patients. Housing and homelessness have been identified as a *top* community priority and with the support of HB 4123 we now have the funding and location to make the Navigation Center a reality. The Center will ensure lack of housing in Wasco County is being addressed by the organization that does it best. MCCAC has been highly successful in preventing houselessness as well as reintegrating houseless community members back into permanent housing. The Navigation Center would allow families to obtain workforce resources to maintain their ability to contribute to society. They would also be a resource to address both the physical and behavioral health of individuals and families.

Wasco County was chosen as one of the eight locations to pilot this program in the state, and we know that there is a need in our community to assist with resources in housing, behavioral health,

employment resources, communal dining, and sanitization facilities that the Navigation Center will provide. One Community Health is in support of the Mid-Columbia Community Action Navigation Center to be located at 2505 W. 7<sup>th</sup> St. in The Dalles.

Signed,

Max Janasik Chief Executive Officer One Community Health mjanasik@onecommunityhealth.org

#### CITY of THE DALLES



313 COURT STREET THE DALLES, OREGON 97058

> (541) 296-5481 FAX (541) 296-6906

## **AGENDA STAFF REPORT**

**AGENDA LOCATION:** Action Item #10-A

MEETING DATE: March 28, 2022

**TO:** Honorable Mayor and City Council

**FROM:** Angie Wilson, Finance Director

**ISSUE:** Resolution No. 22-009 Authorizing Transfers of Budgeted

Amounts Between Categories of Various Funds of the City Of The Dalles Adopted Budget, Making Appropriations and Authorizing

Expenditures for Fiscal Year Ending June 30, 2022

RELATED COUNCIL GOAL: Balanced Budget

**BACKGROUND:** Oregon Budget Law recognizes that after the beginning of the fiscal year, changes in appropriations in the budget sometimes become necessary and so allows for those changes via supplemental budgets and budget amendments. Supplemental budgets add funds to existing budgets, while budget amendments move already budgeted funds between categories of the same fund without adding to the fund's total budget.

The proposed resolutions contain the following items:

Resolution No. 22-009 transfers \$92,000 from the Contingency line item of the General Fund to cover the following items:

1) \$90,000 is needed from the General Fund Contingency to compensate The Dalles Police Department. Due to several Police Officers resigning, the Police Department is significantly understaffed and is requesting an additional \$80,000 in the overtime budget of the Personnel Services and \$10,000 is needed in the clothing line item for uniforms for the new officers that are onboarding.

2) \$2,000 is needed from the General Fund Contingency to the Animal Control Department for additional clothing. The current Animal Control Officer has put his resignation in and a new uniform will be needed.

Budget Changes 3/28/2022 Page 1 of 2

Resolution No. 22-009 transfers \$24,000 from the Airport Contingency line item of the Airport Fund to cover the following items:

1) \$24,000 is needed from the Airport Contingency for additional monies for property taxes that was inadvertently left out of the budget.

<u>BUDGET IMPLICATIONS</u>: Resolution No. 22-009 transfers currently budgeted amounts, and does not have any impact on the total budget of the General Fund or the Airport Fund.

## **COUNCIL ALTERNATIVES:**

- 1. Staff recommendation: Move to adopt Resolution No. 22-009 Authorizing Transfers of Budgeted Amounts between Categories of Various Funds of the City of The Dalles Budget, Making Appropriations and Authorizing Expenditures for Fiscal Year Ending June 30, 2022.
- 2. Direct staff to make changes to the proposed resolutions and bring the resolutions back to a future Council meeting for consideration.
- 3. Decline to take action.

Budget Changes 3/28/2022 Page 2 of 2

#### **RESOLUTION NO. 22-009**

## A RESOLUTION AUTHORIZING TRANSFERS OF BUDGETED AMOUNTS BETWEEN CATEGORIES OF VARIOUS FUNDS OF THE CITY OF THE DALLES ADOPTED BUDGET, MAKING APPROPRIATIONS AND AUTHORIZING EXPENDITURES FOR THE FISCAL YEAR ENDING JUNE 30, 2022.

**WHEREAS**, during the budget year certain funds may experience expenditures above approved category limits; and

**WHEREAS**, Oregon Budget Law recognizes these events and allows for transferring of funds between approved category limits within and between funds; and

**WHEREAS**, \$2,000 is needed in the Animal Control Department to cover additional uniforms for the Animal Control officer that was not budgeted; and

**WHEREAS**, \$80,000 is needed from the Contingency fund to compensate the Police Department for additional overtime in the personnel services; and

**WHEREAS**, \$10,000 is needed from the General Fund Contingency to the City Clerk Department to cover Open Media for Live Streaming; and

**WHEREAS**, \$24,000 is requested from the Airport Contingency Fund for additional property taxes that was inadvertently left out of the budget; and

## NOW, THEREFORE, BE IT RESOLVED BY THE CITY COUNCIL AS FOLLOWS:

<u>Section 1.</u> <u>Authorizing Budget Transfers</u>. The City Council hereby authorizes the following transfers of funds between budgeted categories and funds:

FUND OR DEPT.	<b>BUDGETED</b>	<b>NEEDED</b>	REALLOCATED
GENERAL FUND (001)			
from General Fund Contingency	\$ 811,453	\$ 719,453	- \$ 92,000
to Police Department	\$ 4,650,142	\$ 4,740,142	+ \$ 90,000
to Animal Control	\$ 81,813	\$ 83,813	+ \$ 2,000

## **AIRPORT FUND (061)**

from Contingency \$ 366,856 \$ 342,856 - \$ 24,000 to Airport \$ 3,316,542 \$ 3,340,542 + \$ 24,000

<u>Section 2. Effective Date</u>. This Resolution shall become effective upon adoption by the City Council and shall remain in effect until receipt and acceptance of the FY21/22 audit report.

## PASSED AND ADOPTED THIS 28th DAY OF MARCH, 2022.

Voting Yes, Councilors:  Voting No, Councilors:  Absent, Councilors:  Abstaining, Councilors:	
	MAYOR THIS 28 <sup>th</sup> DAY OF MARCH, 2022.
SIGNED:	ATTEST:
Richard A. Mays, Mayor	Izetta Grossman, CMC, City Clerk

#### CITY of THE DALLES



313 COURT STREET THE DALLES, OREGON 97058

> (541) 296-5481 FAX (541) 296-6906

## AGENDA STAFF REPORT

**AGENDA LOCATION:** Discussion Item # 11-A

MEETING DATE: March 28, 2022

**TO:** Honorable Mayor and City Council

**FROM:** Dawn Marie Hert, Senior Planner

Community Development Department

**ISSUE**: Draft Stream Corridor Overlay Code Amendments: Discussion of

draft code amendments as recommended in The Dalles

Comprehensive Plan, Volume II: Background Document: K. Middle Columbia-Hood (Miles Creeks) Sub-basin Total Maximum

Daily Load (TMDL) Implementation Plan, 2021

BACKGROUND: On September 16, 2021, the City Planning Commission conducted a public hearing regarding the proposed addition of the *Total Maximum Daily Load Implementation Plan* to Volume II: Background Documents of the City's Comprehensive Plan, and voted unanimously to recommend approval of Comprehensive Plan Amendment #50-21. November 22, 2021, City Council approved General Ordinance No. 21-1386 approving the ancillary document. This adopted Implementation Plan incorporates existing management strategies, as well as an assessment of how City operations could be modified to better meet Total Maximum Daily Load (TMDL) allocations. Management strategies include education about riparian protection, evaluation of roads located along perennial streams for impediments to load allocation attainment, restoration of river shading and/or channel condition on City owned properties, and consideration of riparian protection ordinances and low impact development building practices.

The main goal of the City of The Dalles TMDL Implementation Plan is to reduce all stream pollutants to comply with the requirements of the Clean Water Act for the three creeks located inside the City of the Dalles. These are Chenowith Creek, Mill Creek and Threemile Creek. At this time, temperature was the only identified pollutant source exceeding the maximum levels; therefore, the Plan's primary focus will be to reduce temperature. However, the management strategies will be beneficial not only to reducing

ASR Page 1 of 4

temperature, but also to help reduce stream erosion and sediment within the streams and help maintain bacteria and oxygen at appropriate levels.

The first modification proposed in the TMDL Implementation Plan includes text modifications to The Dalles Municipal Code. The Community Development Department (CDD) implements and regulates this code and all references to the Stream Corridor (SC) Overlay. This Overlay zone complies with the safe harbor provisions of OAR 660-023-0090(8). This Overlay includes Chenowith Creek, Mill Creek and Threemile Creek and was created with the intentions of reducing stream temperature, preventing stream habitat degradation, and to protect/restore fish-bearing stream corridors. The SC Overlay additionally applies to areas within The Dalles Urban Growth Boundary (UGB) and includes the corridor extending upland 50 feet from the tops-of-bank of the three identified fish-bearing streams. All new development needs to be located outside of the Stream Corridor Overlay; maintaining a 50 foot setback from the streams.

While the Municipal Code normally relies on this 50-foot setback for new development, there are two ways it can be reduced. One is through a "Stream Corridor Setback Modification" and the other is through a "Hardship Adjustment". The CDD is proposing to modify and update these two exceptions in the Municipal Code by reducing the potential setbacks allowed (highlighted strikethrough is proposed as removed, highlighted bold is proposed as new):

10.5.130.030 Determination and Modification of SC Overlay District Boundaries
The stream corridor setbacks shall be 50 feet from the top-of-bank as shown on The
Dalles Stream Corridor Inventory. An applicant for development may rely on this map to
determine how a stream corridor setback affects an individual property. However, this
mapped setback may be modified in two ways:

A. Stream Corridor Delineation Process. The Planning Director may approve a modification stream top-of-bank ("bankfull stage" or the "two year recurrence flood elevation" defined in DSL Administrative Rules (OAR 141-085-0510(5)), based on site survey prepared by a registered land surveyor. The required setback shall be revised accordingly.

**Proposed Update #1:** Remove Section 10.5.130.030(B) which currently allows for the 50-foot stream setback to be reduced by 50% when a riparian restoration plan is submitted. Removing this setback modification provision will bring our code in compliance with State of Oregon safe harbor rules and regulations. Removal of this reduction will be proposed for City Council consideration:

- B. Stream Corridor Setback Modification. The Planning Director may reduce the stream corridor setback in "developed" areas shown on The Dalles Stream Corridor Inventory to 25 feet—when all of the following criteria are satisfied:
  - 1. The applicant agrees to restore riparian vegetation within the remaining 25-foot setback area by implementing a riparian restoration plan approved by the Planning Director.

ASR Page 2 of 4

- 2. The riparian restoration plan shall be prepared by a wetland scientist, government agent, or other professional with expertise in riparian plants and restoration techniques acceptable to the Planning Director.
- 3. The plan shall ensure removal of invasive plant species and replacement with suitable native plant species that will effectively shade the stream and minimize stream bank erosion.
- 4. The plan shall include provisions for monitoring and replacement of native plants over at least a three year period.
- 5. The Planning Director may require a riparian conservation easement for the remaining protected stream corridor.

**Proposed Update #2:** Amend Section 10.5.130.030(C) that allows for a Hardship Adjustment of 67% to the 50-foot stream setback. A maximum Hardship Adjustment of 40% to the 50-foot setback requirement will be proposed for City Council consideration:

- C. Hardship Adjustment. The Planning Commission may approve a hardship adjustment to the stream setback provisions of this chapter, without going through a formal variance process, under the following circumstances:
  - 1. Where application of the stream setback provisions of this chapter makes it impossible to build a structure (including a building, required parking and access) otherwise permitted in the underlying zoning district, the Planning Commission may allow reductions of the setback standards of the underlying zoning district by up to 67% 40% to permit the siting of such structures to avoid infringing on the stream setback area.

**Proposed Update #3:** Amend Section 10.5.130.030(C) (2), which allows 3,000 square feet of impervious surface area within the 50-foot stream setback if it is still considered impossible to build after considering the effect of a Hardship Adjustment. A maximum of 500 square feet of impervious surface area within the 50-foot setback, after consideration of a Hardship Adjustment, will be proposed for City Council consideration:

- 2. If, after considering the effect of hardship setback adjustments, it is still impossible to build a structure permitted in the underlying zoning district, the Planning Commission may approve up to 3,000 500 square feet of impervious surface area within the required stream setback area, provided that:
  - a. The structure, parking and access area is located as far from the top of bank as reasonably possible; and
  - b. The applicant submits a stream corridor restoration plan prepared to the specifications set forth in Section 10.5.130.030(B).

ASR Page 3 of 4

## **NEXT STEPS:**

Staff will submit a formal land use application for the Zoning Ordinance Amendments detailed above. A notice of these code amendments will be sent to the Department of Land Conservation and Development (DLCD) and Wasco County Planning in March. Notification of the Legislative Public Hearings before the Planning Commission and City Council will be published in the local newspaper. At this time, staff has planned the Planning Commission public hearing to be held April 21, 2022 followed by the City Council public hearing on May 9, 2022.

**BUDGET IMPLICATIONS:** None

## **COUNCIL ALTERNATIVES:**

No action is required this is a Discussion Item only

ASR Page 4 of 4

#### CITY of THE DALLES



313 COURT STREET THE DALLES, OREGON 97058

> (541) 296-5481 FAX (541) 296-6906

## AGENDA STAFF REPORT

**AGENDA LOCATION:** Discussion Item # 11 B

MEETING DATE: March 28, 2022

**TO:** Honorable Mayor and City Council

**FROM:** Dawn Marie Hert, Senior Planner

Community Development Department

**ISSUE**: Update and Discussion of Draft Comprehensive Goal 9 Revisions:

Comprehensive Plan Amendments and adoption of the

Employment Opportunities Analysis and Employment Buildable Lands Inventory documents to *The Dalles Comprehensive Plan*,

Volume II: Background Documents

**BACKGROUND:** In October of 2020, Angelo Planning Group (APG) completed the methodology and updated results of the 2020 Employment Buildable Lands Inventory (BLI). The BLI was created as the second phase of the Employment Opportunities Analysis (EOA). The first phase of the EOA, conducted by Bridge Economic Development, identified employment conditions and trends, target industries, employment land needs, and draft strategies and actions to achieve the City's economic objectives. This refined BLI will be used to update the City's recommended economic development strategies and actions.

This inventory covers land within the City's urban growth boundary (UGB) consistent with Oregon statutory and administrative rule requirements. It does not cover land within the community of Dallesport, Washington, although that area is considered part of a larger regional employment area from an economic development perspective.

<u>Planning Commission Recommendation on November 19, 2020</u>. At the November 19, 2020 meeting, the City's consultant presented a thorough summary detailing the project and findings to the Planning Commission. Staff discussed options for moving forward and determined there were two options for the Planning Commission to consider.

Staff's recommendation to the Planning Commission was to delay adoption of the Buildable Land Inventory until the data showed that The Dalles is deficient in its supply

ASR Page 1 of 3

of employment land over the coming 20-year time horizon. The 2020 BLI results showed that the City had sufficient supply of employment land during the horizon. Staff pledged to return with an update to the Employment BLI data within two years for Planning Commission and City Council consideration.

After a very thorough discussion by the Planning Commission detailing the pros and cons of the options, the Planning Commission reached consensus to recommend that the City Council adopt the Employment Opportunities Analysis; Employment Buildable Lands Inventory. The Planning Commission stated that if the data is adopted, it can be useful in highlighting the need for more industrial land in The Dalles area. The Planning Commission believed that if the data was <u>not</u> adopted and incorporated into the City's Comprehensive Plan, it would be difficult for staff to use the data in future policy discussions about land supply.

<u>City Council discussion on February 8, 2021</u>. At the February 8, 2021 City Council meeting, staff offered options for discussion. The Council was divided on which option to choose and asked that staff return to discuss this again at a future meeting.

Ultimately, the Council asked staff to evaluate how much time and effort it would take to adopt the BLI, incorporating it into the Comprehensive Plan. Staff evaluated the option and believed the Comprehensive Plan amendments and the legislative hearing process would take approximately four to six months. Staff explained to Council that they had the capacity to complete this work with the assistance of APG, if they decided to move forward with this option.

Staff concluded that the new recommended option from the Planning Commission was to adopt the Employment BLI and incorporate it into The Dalles Comprehensive Plan. This option ensured that the current data would be used in future policy discussions about local land use needs.

<u>City Council direction to staff on April 12, 2021</u>. At the April 12, 2021 meeting, the Council unanimously agreed with the Planning Commission and staff recommendation and directed staff to proceed with the adoption of the Employment Opportunities Analysis; Employment Buildable Lands Inventory, and amend the Comprehensive Plan.

<u>Planning Commission meeting on March 17, 2022.</u> Staff presented the proposed modifications to the Comprehensive Plan for discussion.

<u>DISCUSSION:</u> The City's consultant, APG, recently completed a series of draft narratives and policy amendments that were included in the action plan and generated from the 2020 Employment Buildable Lands Inventory (BLI). The Comp Plan Goal 9 Revisions Documents (APG 2020), Economic Development Action Plan (Bridge Economics, 2019) as well as the Additional Economic Development Action Plan formulated from the public hearings and task force meetings (APG, 2020) have been attached for review.

Staff will discuss these proposed amendments during the City Council meeting, with specific emphasis on the policy revisions in Goal 9. The Council is encouraged to review these documents and reach out to staff with any questions either prior to, during or after

ASR Page 2 of 3

the meeting.

**NEXT STEPS:** Staff will submit a formal land use application for the Zoning Ordinance Amendments detailed above. A notice of these code amendments will be sent to the Department of Land Conservation and Development (DLCD) and Wasco County Planning in March. Notification of the Legislative Public Hearings before the Planning Commission and City Council will be published in the local newspaper. At this time, staff has planned the Planning Commission public hearing to be held April 21, 2022 followed by the City Council public hearing on May 9, 2022.

## **BUDGET IMPLICATIONS:** None

## **COUNCIL ALTERNATIVES:**

No action is required this is a Discussion Item only.

## **ATTACHMENTS:**

Exhibit A - Employment Buildable Lands Inventory, Angelo Planning Group, Oct. 2020

Exhibit B - Comp Plan Goal 9 Revisions Doc, Angelo Planning Group, 2022

Exhibit C - Economic Development Action Plan, Bridge Economics, 2019

Exhibit D - Additional Economic Development Action Plan, Angelo Planning Group, 2020

ASR Page 3 of 3



#### MEMORANDUM

## **Employment Buildable Lands Inventory – FINAL DRAFT**City of The Dalles Employment Opportunities Analysis

DATE October 8, 2020

TO Alice Cannon and Dawn Hert, City of The Dalles

FROM Andrew Parish, Clinton "CJ" Doxsee, and Matt Hastie, APG

CC Alisa Pyszka and, Bridge Economic Development

#### INTRODUCTION

This memorandum describes the methodology of and updated results of the 2020 Employment Buildable Lands Inventory (BLI). The BLI represents the second phase of an Economic Opportunities Analysis (EOA) for the City. The first phase of the EOA, conducted by Bridge Economic Development, identified employment conditions and trends, target industries, employment land needs, and draft strategies and actions to achieve the City's economic objectives.

This memo has been revised from a previous draft based on comments provided by members of the project's Stakeholder Advisory Committee (SAC), the Planning Commission, and City Council. It also reflects additional analysis by the consulting team in response to the received comments, as well as a continued emphasis on consistency with state requirements and standards and direct consultation with staff from the Oregon Department of Land Conservation and Development (DLCD). The memorandum in Attachment A provides a more in-depth summary of revisions that were considered and/or incorporated. Changes to the analysis and resulting assessment included:

- Clarifying how certain types of property constraints are addressed in the inventory.
- Reclassifying, adding, or removing a number of inventory properties based on SAC feedback.
- Comparing the BLI with employment land needs identified in the Phase 1 EOA.
- Assessing and describing the need for industrial sites of specific sizes.

Once the BLI has been further refined as needed, it will be used to update the City's recommended economic development strategies and actions. The BLI also will be used to inform the upcoming Westside Planning process.

This inventory covers land within the City's urban growth boundary (UGB), consistent with Oregon statutory and administrative rule requirements. It does not cover land within the community of Dallesport, Washington although that area is considered part of a larger regional employment area

from an economic development perspective. As an example, the City of The Dalles co-owns the Dallesport Airport and markets land there for economic development purposes.

## **Regulatory Basis**

The BLI is conducted consistent with the requirements of statewide planning Goal 9 and the Goal 9 administrative rule (OAR 660-009).

- 1. **Economic Opportunities Analysis (OAR 660-009-0015)**. The Economic Opportunities Analysis (EOA) requires communities to identify the major categories of industrial or other employment uses that could reasonably be expected to locate or expand in the planning area based on information about national, state, regional, county or local trends; identify the number of sites by type reasonably expected to be needed to accommodate projected employment growth based on the site characteristics typical of expected uses; include an inventory of vacant and developed lands within the planning area designated for industrial or other employment use; and estimate the types and amounts of industrial and other employment uses likely to occur in the planning area.
- 2. Industrial and commercial development policies (OAR 660-009-0020). Cities with a population over 2,500 are required to develop commercial and industrial development policies based on the EOA. Local comprehensive plans must state the overall objectives for economic development in the planning area and identify categories or particular types of industrial and other employment uses desired by the community. Local comprehensive plans must also include policies that commit the city or county to designate an adequate number of employment sites of suitable sizes, types and locations. The plan must also include policies to provide necessary public facilities and transportation facilities for the planning area.
- 3. Designation of lands for industrial and commercial uses (OAR 660-009-0025). Cities and counties must adopt measures to implement policies adopted pursuant to OAR 660-009-0020. Appropriate implementation measures include amendments to plan and zone map designations, land use regulations, public facility plans, and transportation system plans. More specifically, plans must identify the approximate number, acreage and characteristics of sites needed to accommodate industrial and other employment uses to implement plan policies, and must designate serviceable land suitable to meet identified site needs.

As noted above, the City of The Dalles has already developed an economic development strategy that incorporates two distinct elements. First is a long-term evaluation of the city's 20-year projected employment growth and corresponding amount of land necessary to accommodate that growth. Second is a short-term 5-year action plan for immediate programs and projects that the city and its economic development partners can implement to grow the existing economic base. This analysis builds on the first element – the EOA – through developing the BLI.

## **BLI Methodology**

Consistent with OAR 660-009-0015, the BLI is conducted in several steps, described below.

- **Step 1: Determine Land Type** This step identifies all land within the UGB as either residential, employment, or other, based on zoning and other characteristics.
- Step 2: Identify and Calculate Constraints This step identifies development constraints and removes them from the inventory to get an accurate measurement of the amount of developable land within the UGB.
- Step 3: Classify Land by Development Status This step classifies land into categories of Vacant, Partially Vacant, Developed, and Committed, based on a series of filters using available data.
- **Step 4: Inventory Results** This step reports the results of the analysis in various ways, and accounts for land needed for right-of-way and other public uses to arrive at total developable net acreage within the UGB.
- Step 5: Comparison of Need and Supply This step compares the supply of buildable land identified in the inventory with the land needs projected in Phase 1 of the EOA and describes the need for parcels of different sizes zoned for industrial uses.

The remainder of this memorandum addresses each of the above steps in turn.

#### STEP 1: DETERMINE LAND TYPE

Land in the City of The Dalles is categorized into Residential, Employment, and Other. This classification is made primarily by zoning designation as shown in Figure 1. Exceptions were made for cases based on existing land use, property ownership, or other circumstances. This categorization is broadly consistent with the 2016 residential BLI conducted by the City and APG, with the following general changes:

- Changes in zoning (i.e. change from residential to employment zones or vice versa).
- Limitations due to available access (i.e. slope constraints).
- Reductions to amount of unconstrained land to reflect portion of sites within UGB.
- Some properties owned by the Port of The Dalles are located just outside the floodplain, but near the riparian zone along the Columbia River, including one with a trail. These properties were removed from the inventory as constrained or committed to natural resources and/or recreational use.
- The Amerities Plant property, which is located outside of assessed tax lot records, was categorized as Employment.<sup>1</sup>

<sup>&</sup>lt;sup>1</sup> Because the site is located outside of assessed tax lot record data, there are no tax assessor records that would typically be used to determine if the site is vacant, developed, or redevelopable. The site is largely developed based on visual inspection from aerial photos and confirmation from local stakeholder input, including property owner representatives.

Figure 1: The Dalles Zoning Designations

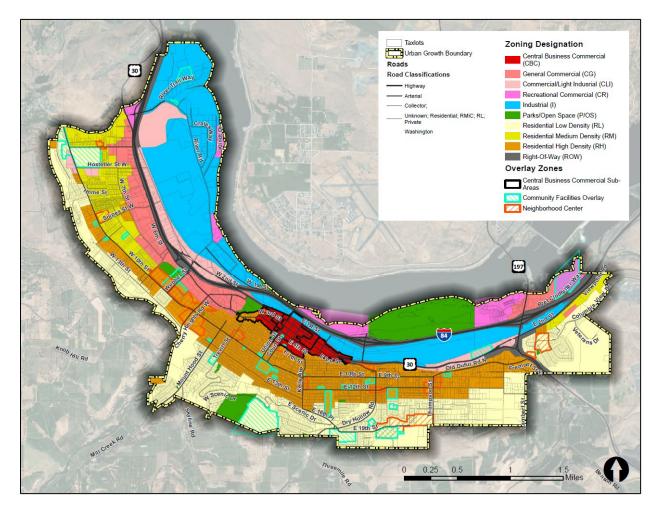


Figure 2: The Dalles Land Types

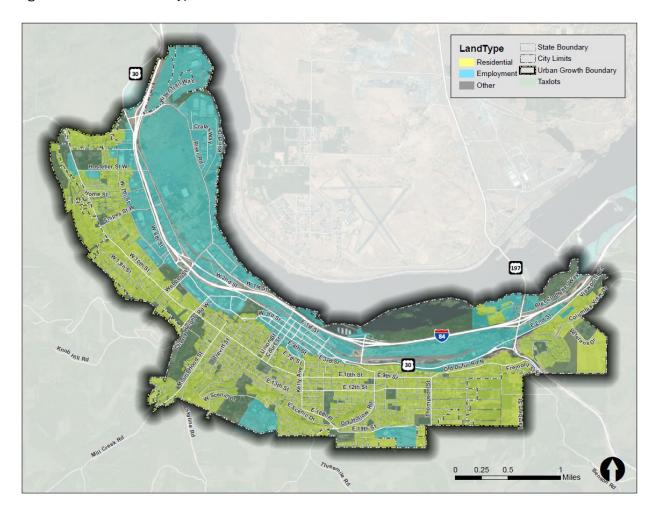


Table 1: The Dalles Land Type

	Number of Tax Lots	Gross Acres <sup>2</sup>
Employment	885	1,518
Residential	5,690	1,724
Other	129	1,109
Total <sup>3</sup>	6,704	4,352

<sup>&</sup>lt;sup>2</sup> Acres rounded down to whole number

<sup>&</sup>lt;sup>3</sup> Gross acreage includes a limited number of tax lots that are partially located inside The Dalles UGB.

### **STEP 2: CALCULATE CONSTRAINTS**

As defined in OAR 660-009-005, "Development Constraints" are factors that temporarily or permanently limit or prevent the use of land for economic development. Development constraints include, but are not limited to, wetlands, environmentally sensitive areas such as habitat, slope, topography, infrastructure deficiencies, parcel fragmentation, or natural hazard areas. The constraints used for this analysis include:

- Slopes greater than 25% (Source: Oregon Department of Geologic and Mineral Industries)
- FEMA Flood Hazard Area (Source: FEMA)
- Wetlands (Source: US Fish and Wildlife Service National Wetlands Inventory)
- Area within 50' of Chenoweth Creek (Source: Oregon Geospatial Enterprise Office)
- The superfund site is considered an environmental constraint and removed
- Bonneville Power Administration (BPA) Right-of-Way Easements<sup>4</sup>

Land affected by these constraints is removed from the inventory. Figure 3 shows the location of these constraints.

Some land within the study area are subject to additional cost constraints such as cultural/archeological sites or areas within the City's geohazard overlay. Cultural/archeological sites may be protected or prohibited from development or may require additional documentation or protection of resources found on the site.<sup>5</sup> Regulations for sites within the geohazard overlay require studies by qualified geologic specialists to be prepared prior to developing the site and that structures be designed and built to withstand geologic conditions.

Although these cost constraints pose a limitation to site developability, they are still considered to be buildable over the planning horizon and have not been removed from the inventory. Cost constraints represent an added cost to development, making its developability less attractive or feasible relative to other sites. However, it does not prohibit the site from developing within the planning horizon. Sites that encounter some form of cost constraint would require additional investment in the form of time or money to be developed.

To the extent that property owners can provide additional information that shows that development is prohibited on all or a portion of these sites within the planning horizon, that acreage can be deducted from the total inventory.

<sup>&</sup>lt;sup>4</sup> The BPA administers an application process for development within its easements. Although certain types of development are allowed in these areas, BPA staff and applicants note that no structures are allowed within the easement areas and non-structural development (i.e. parking lots) is extremely limited and site-dependent. In addition, accommodating development on a site with an easement typically requires relocating easements and facilities at the owners expense. Such relocation processes are very costly and can take years to complete. As a result, all land within BPA easements is considered constrained from development for the purposes of the inventory.

<sup>&</sup>lt;sup>5</sup> Locations of cultural/archeological sites are not publicly available to protect the resource. A site is considered developable until this information is known, at which point appropriate mitigation measures would be identified and implemented.

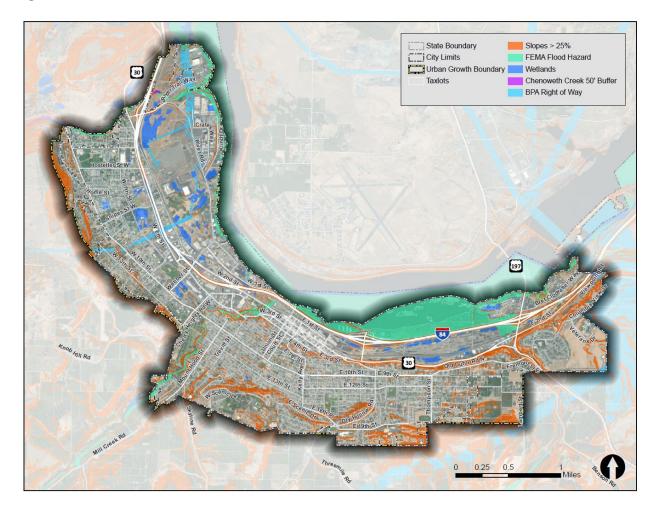


Figure 3: The Dalles Development Constraints

Table 2: The Dalles Development Constraints

Category <sup>6</sup>	Gross Acres Within Tax Lots	Gross Constrained Acres	Gross Buildable Acres	
Employment	1,518	407	1,110	
Residential	1,724	314	1,410	
Other	1,109	403	706	
Total	4,352	1,125	3,226	

<sup>&</sup>lt;sup>6</sup> Acres rounded down to whole number

#### STEP 3: CLASSIFY EMPLOYMENT LAND BY DEVELOPMENT STATUS

Employment land within the study area was classified by development status, as follows:

- "Vacant" land meets one or more of the following criteria:
  - o equal to or larger than ½ acre and not currently containing permanent improvements <sup>7</sup>
  - equal to or larger than 5 acres where less than ½ acre is occupied by permanent buildings or improvements
  - o improvement value is less than \$5,000 or less than 5% of the property's land value.
- "Partially Vacant" land has an improvement value of between 5% and 40% of the land value, or is greater than one acre in size with at least ½ acre not improved (based on aerial photo). This land will assume that 50% is vacant/50% is developed unless aerial photos or other information shows otherwise.
- "Developed" land has an improvement value greater than 40% of the land value and does not meet the definition of vacant or partially vacant.
- "Committed" land is either vacant or partially vacant but has been removed from inventory as being developable because the property is committed to a non-employment use or cannot be developed for an employment use during the planning period. Committed land does not include properties planned for some type of employment use by the existing owner, but not necessarily available to other businesses for sale or lease. The following areas are not anticipated to develop over the planning horizon based on input from local stakeholders.
  - The Port of The Dalles owns several commercial and industrial properties within the study area. Many of these properties currently do not have improvements on them (\$0 improvements value according to tax assessor data). The Port identified several of these properties that would not be developable within the study horizon. These properties were categorized as committed.
  - Several properties are owned by the federal government.<sup>8</sup> There are no known plans for these sites to develop or redevelop within planning horizon. These properties are classified as committed and removed from available land inventory.

<sup>&</sup>lt;sup>7</sup> Improvements include anything with an "improvement value" as defined by the Wasco County tax assessor, consistent with state administrative rule and statutory definitions. Examples typically include buildings or other permanent structures, associated equipment or machinery, and utility facilities located on the site. Improvements for taxation purposes are further defined in Oregon Administrative Rule (OAR) 150-037-0010.

<sup>8</sup> Oregon Administrative Rules allow for federally owned properties to be removed from a BLI.

Table 3: Summary of Employment Land Gross Acreage by Development Status9

Employment	Developed	Committed	Partially	Vacant	<b>Total Gross</b>
Zone <sup>10</sup>			Vacant		Acres
СВС	55	2	3	3	65
CG	165	0	3	22	191
CLI <sup>11</sup>	92	0	1	48	142
CR	101	0	1	28	130
I (subtotal)	260	58	6	233	558
Google Sites	40	0	0	182	222
Other Sites	220	58	6	51	336
RL	22	0	0	0	22
Total	697	60	15	336	1,110

The gross acreage of buildable land summarized in Table 3 was reduced further to account for undeveloped sites owned by Google that are subject to non-disclosure agreements which comprise approximately 222 (gross) acres of unconstrained land. The amount of available land at undeveloped Google sites was estimated based on current approximate employment estimates for developed sites in The Dalles. (see Attachment B for methodology). The ratio of projected employment at the existing Google sites, compared to other industrial land in The Dalles, is approximately 0.85. In other words, employment estimates at undeveloped Google sites is anticipated to be approximately 85% of what would typically be assumed for average employment density on other sites in the inventory. This ratio was developed based on employment estimate discussions with Google representatives and Enterprise Zone employment estimates. This analysis is described in more detail in a separate memo. Applying this ratio to undeveloped Google sites results in a reduction of approximately 32 gross acres of vacant Industrial zoned land in the inventory due to these estimated low employment densities.

Figure 4 shows the classification of employment land within the UGB.

<sup>&</sup>lt;sup>9</sup> Source: Wasco County Tax Assessment data; Angelo Planning Group; Stakeholder Advisory Committee input <sup>10</sup> Acres rounded down to whole number

<sup>&</sup>lt;sup>11</sup> The Walmart site is in the CLI zone and comprises of approximately 38 vacant acres. The site was confirmed vacant during a site visit. A portion of the site received land use approval for a Walmart facility. However, the decision was appealed and is still under review in the legal appeals process. The site is considered vacant and considered buildable for this analysis because no building permit has been issued and the land use approval itself does not guarantee the site's development.

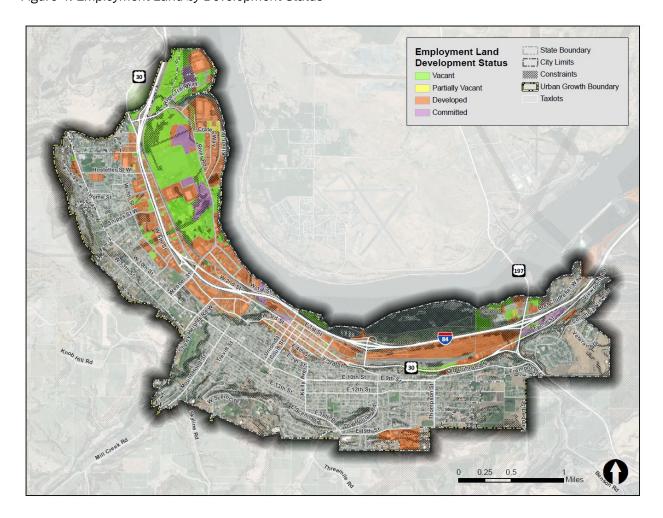


Figure 4: Employment Land by Development Status

#### **STEP 4: PRELIMINARY RESULTS**

There is an estimated 319 gross acres of vacant or partially vacant employment land in The Dalles. The gross acreage accounts for the reduction in 32 acres of available land on sites owned by Google based on lower assumed employment densities on those sites. The following assumptions were used to determine the net acreage of land within the City. The assumptions are consistent with those used in Phase 1 of the EOA.

- 50% of all employment land identified as partially vacant will not be developable to account for existing development and infrastructure.
- 15% of industrial employment land (I zone) will be set aside to account for infrastructure, setbacks, etc.
- 20% of commercial employment land (CBC, CG, CLI, and CR zones) and residential land (RL zone) will be set aside to account for infrastructure, setbacks, etc.

There is an estimated 261 acres available for employment land after accounting for existing development on partially vacant land and set asides for infrastructure-related and other needs on vacant land. Table 4 below provides a summary for each zone.

Table 4: Gross & Net Developable Acres of Employment Land

Employment	Partially Vac	ant Land	Vacant Land		Total Buildable
Zone <sup>12</sup>	Gross	Net	Gross	Net	Land
СВС	3	1	3	2	3
CG	3	1	22	18	19
CLI	1	0	48	38	38
CR	1	0	28	22	22
I (subtotal)	6	3	201	171	175
Google Sites	0	0	150	127	127
Other Sites	6	3	51	44	47
Total	15	7	304	253	261

<sup>&</sup>lt;sup>12</sup> Acres rounded down to whole number.

Phase 1 of the City's EOA conducted three analysis scenarios that estimated the projected need for employment land. The scenarios incorporate different growth projections and employment assumptions. Figure 5 provides a summary of the land demand forecast for each scenario. Based on the scenarios, the total need for net buildable acres ranges between 134 to 179 acres.

Figure 5: The Dalles Land Demand Forecast, 2018-2038 (Source: The Dalles Economic Opportunities Analysis & Action Plan, 2019)

Employment Land	New Employment	Sq.Ft./ Employee	Total SF Needed	Floor Area Ratio*	Gross Acres Needed	Net Buildable Acres
Industrial	672	750	503,967	0.15	81.7	69.4
Office	350	250	87,530	0.30	7.1	5.7
Retail	235	350	82,166	0.25	6.1	4.9
Accomodation/Food	351	300	105,263	0.50	3.9	3.1
Institutional	1,057	750	792,795	0.30	64.5	51.6
Total	2,665		1,571,722		163.3	134.7
Employment Land	New Employment	Sq.Ft./ Employee	Total SF Needed	Floor Area Ratio*	Gross Acres Needed	Net Buildable Acres
Industrial	929	750	697,042	0.15	113.0	96.0
Office	459	250	114,711	0.30	9.3	7.5
Retail	180	350	63,077	0.25	4.7	3.8
Accomodation/Food	576	300	172,883	0.50	6.4	5.2
Institutional	1,182	750	886,259	0.30	72.1	57.6
Total	3,326		1,933,973		205.5	170.0
Employment Land	New	Sq.Ft./	Total SF	Floor Area	<b>Gross Acres</b>	Net Buildable
Employment Land	Employment	<b>Employee</b>	Needed	Ratio*	Needed	Acres
Industrial	985	750	739,090	0.15	119.8	101.8
Office	468	250	116,963	0.30	9.5	7.6
Retail	418	350	146,228	0.25	10.9	8.7
Accomodation/Food	418	300	125,459	0.50	4.7	3.7
Institutional	1,186	750	889,446	0.30	72.3	57.9
Total	3,475		2,017,186		217.2	179.7

<sup>\*</sup>Floor Area Ratio (FAR) is the ratio of total usable building area relative to the total area of the site. It allows a consideration of the entire floor area of a building as opposed to its footprint.

Source: OED QCEW and Bridge ED

For comparison purposes, this memorandum generalizes the net buildable land zoning from this land inventory into two categories: commercial (CBC, CG, CLI, CR, and RL zones) and industrial (I zone). The land inventory is based on the City's zoning, each which allow for a range of employment uses. Commercial uses are allowed in most employment zones. By contrast and with few exceptions, industrial uses are limited to the I zone.

A similar generalization is done for employment land categories in the EOA: commercial (Office, Retail, Accommodation/Food, and Institutional) and industrial (Industrial). This comparison generalizes all EOA employment categories as commercial, except for the industrial employment category.

The following table includes a preliminary comparison of the total net buildable land from this inventory with the projected need for employment land based on Phase 1 of the City's Economic

Opportunities Analysis. As summarized in the table, The Dalles has a total surplus of between 82 and 127 net acres of land.

Most of the employment demand is needed for industrial employment (demand for 69 to 101 net acres). Based on the land inventory, the City can accommodate that demand within the planning horizon with a supply of approximately 175 net acres of buildable land zoned for industrial use.

The need for commercial employment is lower, with approximately 65 to 78 net acres needed. According to the BLI, The Dalles has an estimated available supply of 86 net acres of buildable land.

Employment Zone <sup>13</sup>	Estimated Net Land Demand (acres)	Net Buildable Land (acres)	Surplus/ Deficit (acres)
Commercial	65 – 78	86	8-21
Industrial	69 – 101	175	74 – 106
Total	134 - 179	261	82 – 127

Table 5: Land Demand Acreage and Buildable Land Inventory Comparison Summary

In addition to estimating an overall land need, Bridge Economic Development (Bridge) has assessed the need for sites of different sizes to meet typical industrial employment needs of target industries in The Dalles (see accompanying April memorandum). The purpose of this analysis is to summarize initial information about the market for certain size properties and to elicit feedback from the project Stakeholder Advisory Committee about these observations, including opinions about the ability of available industrial sites to accommodate the type of future projected users identified in the memo.

In their assessment, Bridge identified the need for a combination of both smaller sites (2-5 acres) and larger sites (12-18 acres). Smaller sites typically are needed for office and warehouse space with buildings that range from 3,000 to 16,000 square feet for various tenants and which come with dock and grade loading. Larger sites generally accommodate one large or a few larger manufacturing facilities. These building types have different loading and parking requirements than the smaller multi-tenanted buildings and therefore have a more efficient site layout or higher floor area ratio (FAR) than the buildings on smaller sites. This information is described in more detail in the separate memo prepared by Bridge, including examples of these types of sites in The Dalles and other comparable communities.

The following table summarizes the number of vacant or partially vacant sites identified in the BLI in these and other size categories in the Industrial zone. Only sites in the Industrial Zone were counted. The number of sites for all categories are based on the number of unconstrained acres,

<sup>&</sup>lt;sup>13</sup> Acres rounded down to whole number.

the 50% deduction of developable land for partially vacant properties, and 15% set aside deduction for right-of-way for properties over five acres in size. The number of sites does not reflect the deductions associated with Google sites.

As summarized in the table, the City has buildable sites available in all categories. There are nine smaller (2-5 acre) sites and one larger (12-18) acre site available within the study area. The larger sites are currently owned by Google. Several of the sites in the 0-2 acre category include just under two acres of unconstrained land (e.g., 1.84 acres).

Table 6: Industrial Site Size Category Summary, Industrial Zone

	0-2	2-5	5-12	12-18	18+
	acres	acres	acres	acres	acres
Partially Vacant					
Number of Sites	7	0	0	0	0
Acres	3	0	0	0	0
Vacant					
Number of Sites	24	9	1	1*	3*
Acres	13	27	9	12	141
<b>Total Number of Sites</b>	31	9	2	1	3
Total Acres	16	27	19	12	141

<sup>\*</sup> Sites under Google's ownership

There is limited potential for site consolidation among industrial sites that are under five acres in size. Most sites do not have common ownership and share a contiguous tax lot boundary.

The sites that do have consolidation potential are primarily located on River Trail Way and owned by the Port of The Dalles. Several of the sites share contiguous tax lot boundaries and could be combined into larger sites if sold to or developed by the same owner in the future. The unconstrained acreage among these sites ranges from a half-acre to just under three acres in size.

#### Additional Observations

• This inventory documents the supply of land within the City of The Dalles that is buildable pursuant to Oregon statutes and administrative rules. As used in this inventory, buildable land represents the capacity for additional projected employment during the next 20 years. In other words, buildable land assumes a site can accommodate increased employment growth based on the potential to increase the amount of development on a site. Land identified as buildable for the purpose of this analysis does not guarantee that identified sites are currently available for sale, lease, or development to employers or that all sites will be available during the planning period.

- Because some of the City's larger vacant, partially vacant, and redevelopable employment sites are owned by companies that have acquired properties for development but do not have immediate plans for development and do not plan to sell or lease these properties, there is a lesser supply of properties that are more traditionally "available" for development in the short term. For example, all of the larger sites (greater than 12 acres in size) are owned by Google. As a result, they are not anticipated to be available to other users but are appropriately included in the City's 20-year supply of buildable employment land.
- A significant percentage of the land in the City's inventory of industrial sites, particularly larger sites, are owned and planned for future use and development by Google (approximately 127 acres of the 175 acres of buildable industrial land). This means that just under 50 acres of land in the inventory are available to other users. In this respect, the City has put a significant of its available industrial land in one landowner "basket" with a much smaller relative supply available to others.
- Regionally, there is a larger supply of buildable employment land, including property within the Dallesport Airport area. However, this land cannot be included in the BLI because it is not within The Dalles UGB.
- It will be important for the City to continue to monitor its supply of buildable land. To the extent that one or more large industrial sites are developed in the near to medium-term, such actions could result in a shortage of buildable industrial land at that point.

## The Dalles Comprehensive Land Use Plan

#### **Volume I Appendices**

- Appendix A: Comprehensive Land Use Plan (CLUP) Map
- Appendix B: Guidelines for Land Use Map Classifications

#### **Volume II: Background Documents**

- A. Pioneering The Dalles: A Vision for The Dalles in the Year 2020
- B. Comprehensive Plan, Land Use Map (Ames & Associates, 2002)
- C. Population Forecast for The Dalles (ECONorthwest, 2006)
- D. City of The Dalles Economic Opportunities Analysis\_-(ECONorthwestBridge Economic Development, 20112019)
- E. City of The Dalles Residential Land Needs Report (Winterbrook Planning, 2006) City of The Dalles Economic Development Action Plan (Bridge Economic Development, 2019)
- F. Buildable Lands Inventory Methods and Maps for The Dalles UGB and URA (Winterbrook Planning and the City of The Dalles, 2006) Buildable Lands Inventory Memorandum (Angelo Planning Group, 2020)
- G. Goal 13 Energy and Land Use Analysis (ECONorthwest, 2006)
- H. City of The Dalles Historical Resources Inventory, 1984-85
- I. The Dalles Riverfront Master Plan, October 1989
- J. Hazards Studies
  - a. Geologic Hazards of Northern Wasco, Sherman and Hood River Counties, 1977; Department of Geology and Mineral Industries
  - b. Landslide Hazard Study; Fujitani Hilts & Associates, 1991

#### GOAL #9 ECONOMIC DEVELOPMENT

To provide adequate opportunities throughout the state for a variety of economic activities vital to the health, welfare, and prosperity of Oregon's citizens.

## Background

In 2019, The Dalles developed an economic development strategy that incorporates two distinct elements. First, a long-term evaluation of the City's 20-year projected employment growth and corresponding amount of land necessary to accommodate that growth - the Economic Opportunity Analysis (EOA). Second, a short-term action plan for immediate programs and projects that the City and its economic development partners can implement to grow the existing economic base.

As part of the 2006-07 Comprehensive Plan update, t<u>T</u>he City of The Dalles coordinated closely with the <u>Port Districta</u> broad range of stakeholders, including local employers and property owners, regional

economic development staff, real estate professionals, and City, County and state agency representatives,

to prepare an Economic Opportunities Analysis (EOA) consistent with OAR Chapter 660, Division 9 - the Goal 9 Rule. The EOA was updated in 2011–2019 to reflect changes in circumstances and local policy.

### Recent Economic History Overview

The Dalles economy is linked with the entire region. The City serves as the regional center for the five-county Mid-Columbia Region. With a population of approximately 14,700 people, it is Wasco County's largest city and serves as the County seat. The City well-positioned along Interstate 84, located approximately 85 miles east of Portland and Highway 197 that connects northerly to Dallesport, Washington across the Columbia River.

The City serves as the regional center for retail, government, and institutions such as the Mid-Columbia Medical Center, Columbia Gorge Community College, and Wasco County Courthouse. The Dalles region traditionally thrived on manufacturing industries tied to agriculture and metals such as the aluminum plan. The regional economy has since diversified with the closure of the plan and more recent significant private investments such as the Google data center, the success of the Port attracting new business, downtown investments, and burgeoning unmanned aviation systems (UAS) industry.

## Key aspects of the area's economy include the following:

The Dalles is Wasco County's primary municipality; and is the major employment center of the County. The community has a broad spectrum of diversified employment opportunities underpinned by a base of small industrial/manufacturing companies.

Major employers in The Dalles include Google, the Mid-Columbia Medical Center, Columbia Gorge Community College, The State of Oregon, Fred Meyer, Bi-Mart, K-Mart, Oregon Cherry Growers, Union Pacific Railroad, and several branches of the U.S. Government. Recent events which are expected to influence economic conditions and employment in The Dalles include changes in the economic base and new supporting public facilities. College Arguer as pects of the area's economy include the following:

- The \$66,096,000 C"D3]MH4]annual (2006) production and processing of fruit and grain remains a staple for Wasco County, and agribusiness is expected to remain a strong economic influence on The Dalles. Value added development allows for expansion and retention of these agricultural industries.
- In 1988 a location one mile west of The Dalles was selected as the site for the Columbia Gorge National Scenic Area Interpretive Center ("Gorge Discovery Center"). Opened in 1997, the facility Columbia Gorge National Scenic Area Interpretive Center includes the Wasco County Museum and attracts tens of thousands of visitors each year and offers many educational programs and special exhibits.
- In 1993 a \$7.8 million general obligation bond passed, allowing the <u>bond election allowed</u>
  Columbia Gorge Community College to purchase the former Judson Baptist College site
  current campus facility and to establish its first campus. Since then the campus has continued
  to improve and <u>expand</u>, and serves students from all over the Mid-Columbia region, in both
  Oregon and Washington student numbers have continued to increase.
- In 2006, an \$18,000,000 bond was passed which will be used to up-grade existing buildings and build new ones as the college continues to expand. Program development can provide vocational training to aid business and industrial advancement through work force education and apprenticeships.

- An aging population, together with in migration of retirees, will provide opportunities and challenges as more people retire to and in The Dalles. As one of five medical facilities in the nation to adopt the "Planetree" concept (providing for patient involvement in treatment), Mid-Columbia Medical Center acts as a magnet for quality medical services and specialties. A recent addition to the Medical Center is the Cancer Treatment Center, a state of the art facility. Another recent addition to MCMC includes a Mind/Body Center, which focuses on non-traditional treatments and lifestyle programs.
- In 1990 The Dalles adopted an urban renewal plan to provide new infrastructure, upgrade conditions, and attract new investment to the downtown commercial area. About \$8,000,000 has been invested in the downtown area including streetscape work, historic building restoration and riverfront access.
- The upsurge of windsurfing in the Mid-Columbia since the 1980's brought a modest windfall to the Wasco County economy, adding an additional recreation opportunity to the existing sports of fishing, hunting, rafting and hiking.
- A west side interchange from I-84 was built in XX to service the Discovery Center and the Port Industrial Center. The Dalles is well served by existing rail, river, and air transport.

  Google LLC opened a data center in The Dalles in 2006 and intends to construct new data
- Google LLC opened a data center in The Dalles in 2006 and intends to construct new data centers at other locations the City.
- [any other pertinent updates]
- During the last two decades, the regional economy of The Dalles has diversified with the
  closure of the Northwest Aluminum Specialties aluminum plant and more recent significant
  private investments such as the Google data center, the success of the Port attracting new
  business, downtown investments and burgeoning unmanned aviation systems (UAS) industry.
- The Dalles will continue to promote growth in both traded sector and local sector jobs. As of 2019, The Dalles region consists of 18% traded sector and 82% local sector businesses.
- The Mid-Columbia Economic Development District (MCEDD) region employment increased by 1.2% with most growth realized in the five years between 2014 and 2019. While the Gorge did not experience the Great Recession as severely as the state, it did not begin fully recovering until 2015-2016. MCEDD region employment growth will average 0.9% through 2028.
- Within the MCEDD region, Manufacturing has outpaced all other industries with Klickitat

  County experiencing an annual average of 24% employment growth between 2012 and 2017

  and an almost tripling of its manufacturing employment.
- The median age in The Dalles has held steady at 39.6 since 2010. The Dalles is slightly younger than the overall MCEDD region, which averages a median age of 42.7 but older than the median age of 34.7 in the City of Hood River. Maintaining a relatively younger population will be important to the city's future economic and employment growth prospects in that the city will have a balanced proportion of prime-age working adults to maintain and spur a sustainable level of economic activity.
- As of 2017, the city had 10,697 jobs, with Education and Health Care accounting for more than a quarter of all jobs, followed by Retail Trade, accounting for 15% of jobs. Relative to its employment shed, The Dalles contributes a greater share of employment in Trade, Transportation & Utilities, Information, Education & Health Services and Government.
- As of 2017, 74.3% of The Dalles residents had post-secondary and associate's associate degrees while 20.8% of residents had a bachelor's degree. The degree to which The Dalles is able to maintain or grow future economic activity will depend on the community's ability to

- attract and retain residents with bachelor's degrees and targeted post-secondary education levels.
- Change in local residents' occupational skills in The Dalles indicates a decrease in Management and professional occupations. Moving forward, increased and sustainable economic activity will depend on the reversal of the recent trend in the loss of occupations in management, business, science and arts.

In 1993, and updated in 2002, The Dalles created a community vision statement and action plan to help define its preferred future and initiate action to achieve a more attractive and efficient city. The Dalles is uniquely situated with access via two interstate highways, the river, rail, and air. New developments, such as airport expansion, will improve upon the geographic advantages of the area. [C"D5]

In 2005, the City and Klickitat County, Washington, joined together to improve the airport with the long-term goal of making the airport financially self sufficient. A new Regional Airport Board was established and given additional responsibilities and powers to further the goal. This new management structure will serve the airport, the local economy, and the flying public well for many years to come. With over 500 acres of developable land, the airport represents a huge economic development opportunity. Planned on the airport property is a world-class golf course with related resort activities to be developed on adjacent property.

Significant commercial development activities occurred between 1982-2006, primarily along West 6th Street including, two major Fred Meyer expansions, a 24,000 square foot Home Depot store, a new Safeway store, Walgreens, Columbia River Bank branch, Chevrolet dealership, medical facility, Staples, K. Mart, Bi-Mart, Wal-Mart and several other smaller commercial developments. A motel, market, and service station were constructed near the Highway I 97/1-84 intersection. During the same ten year period, the Port's industrial land base has been completely developed. Development included a major Google technology center, two major manufacturing facilities, and several existing business expansions. Northwest Aluminum Specialties, Interior Motor Freight, United Parcel Service and expansion of existing facilities for Precision Lumber, Cargill Grain, and several more smaller industries have developed on non-Port industrial lands. All of the industrial developments have occurred within or adjacent to the Port's Industrial Center. [C"D6][MH7]

Google's recent decision to locate in The Dalles provides the basis for a high technology cluster industries. The closing of Northwest Aluminum resulted in the loss of jobs, but also created new industrial and commercial employment sites with river, rail and highway access.

# Economic forecast Forecast [C"D8] [MH9]

The Dalles' economic forecast was developed through a combination of analyzing national and state economic trends and soliciting input from local businesses and community members.

Since 2011, there has been a decrease in management and professional occupations. Moving forward, increased and sustainable economic activity will depend on reversing the recent trend in the loss of occupation in management, business, science, and arts. This is also dependent on the increase in educational attainment levels, particularly for residents with bachelor's degrees and targeted post-secondary education levels. Demand for occupations will be greatest in service occupations; primarily food preparation and personal care, but also protective service and building and grounds maintenance. Natural resource related occupations will be in high demand to fill the gap left by upcoming retirements.

To maximize local talent growth, The Dalles should identify and focus on the following types of businesses.

- Advanced Manufacturing (unmanned systems, renewable energy, and aerospace fields)
- High Technology (data centers, data analysis, and software)
- Agriculture
- Health Care

The Columbia Gorge Community College (CGCC) has or is considering educational programs in each of these focus areas and can serve as a critical partner in developing the workforce talent and bolstering these industries. The City can also grow the advanced manufacturing and high technology areas through collaboration with existing industries, particularly through focusing on understanding barriers to growth and developing shared interests with industry leaders. With regards to agriculture – a legacy industry – the Dalles serves an important role in the region, particularly with regards to manufacturing fermentation and value-added agriculture clusters.

Additional information about forecasted future employment and associated land needs is described further in the following sections.

Based on these changing conditions, the following findings describe probable future shifts in employment, and new economic opportunity areas. The Dalles will diversify its economy, recognizing the necessity for family wage jobs which create wealth while acknowledging the opportunities for secondary service jobs within a balanced framework. Based on its five-county regional trade area, The Dalles is situated as the hub of a 75,169 person market (2000 Census: Hood River, Wasco, and Sherman Counties in Oregon; Klickitat and Skamania Counties in Washington). As the largest city within this area, The Dalles is the retail trade center for the Mid-Columbia Region.

The Dalles will maintain its long time position as a regional retail trade center. Adequate commercial spaces, both undeveloped and redevelopable, should support anticipated growth. Tourism growth presents an opportunity to diversify the local economy. Facilities including the Gorge Discovery Center, Wasco County Museum, Riverfront Park and Trail, a wide variety of historic resources and properties, and abundant recreational opportunities provide the basis for this growth area. In addition, community attitudes drawn from the vision statement indicate a desire to improve the livability and attractiveness of The Dalles. The action plan will help carry out the vision.

The economy of an aging population will provide opportunities in services and housing, further supporting The Dalles and the Mid-Columbia Medical Center as the hub of medical services in the Mid-Columbia Region. The creation of a campus and additional buildings for the Columbia Gorge Community College will allow for growth and development of the community's education capabilities, focusing on work force training tailored to business and manufacturing needs that support a balanced economy.

Agribusiness will continue to remain as a strong influence on the local economy, with the potential of creating additional processing and packaging facilities to support new manufacturing jobs.

#### Industrial and Commercial Land Use Needs

In order to capitalize on long range economic and employment shifts, The Dalles will need to add to maximize or improve the efficiency of its existing supply of land for commercial uses within the UGB. Similar conversions of Port industrial lands along the riverfront can produce a mixed use area to accommodate a slightly different market, including freeway commercial and recreational users. Smaller gains are provided through the use of Neighborhood Centers to allow residential and neighborhood commercial uses to develop near focal intersections in town. Finally, The Dalles has voiced a desire to

accommodate reasonable home business opportunities that can provide an affordable start-up location for emerging businesses.

The Northwest Aluminum site provides an excellent commercial and industrial redevelopment opportunity, and will be able to meet The Dalles' need for large employment sites over the next 20 years. Since this employment lands inventory was completed, potential wetlands have been discovered that may have the effect of reducing the supply of suitable commercial and industrial land within The Dalles UGB. The City is committed to completing a local wetlands inventory (LWJ) over the next several years to determine more accurately the supply of suitable employment land with The Dalles UGB. If the supply of suitable employment land as identified in The Dalles EOA, the City will take steps to ensure an adequate supply of suitable employment land, including possible UGB amendments.

## Economic Opportunities Analysis and Action Plan (2006 2018)

The City of The Dalles developed an economic development strategy that incorporates two distinct elements. First is a long-term evaluation, through the first phase of an Economic Opportunity Analysis (EOA), of the city's 20-year projected employment growth and corresponding amount of land necessary to accommodate that growth. Second is a short-term 5-year action plan for immediate programs and projects that the city and its economic development partners can implement to grow the existing economic base. These are parallel but complimentary efforts derived from the same data, research and information provided in the EOA.

#### Economic Opportunity Analysis (2018)

The EOA is comprised of two primary components, each developed throughin separate phases. The first phase focuses on the forecasted employment growth opportunities and estimated amount of demand for new land. The second phase of the EOA evaluated the supply of land to meet this anticipated growth and land demand. In accordance with the Department of Land Conservation and Development (DLCD), only land within Oregon can be considered as part of the phase two supply evaluation. No Washington lands may be considered as part of the evaluation.

Both phases of the EOA were completed in accordance with the requirements of statewide planning Goal 9 and OAR 660-009-0015. The objective of an EOA is "to identify likely industrial and other economic development opportunities and corresponding employment land needs over the planning period of the next 20 years" through an analysis of national, state, regional and local trends and the establishment of community vision, goals and objectives.

The projection of employment growth and the resulting land demand through the year 2038 was developed based on economic and community trends, Oregon Employment Department employment projections, historical employment growth in The Dalles and the regional five-county economic development district (Mid-Columbia Economic Development District region) of which The Dalles is a part as well as community vision and goals.

In addition, the EOA included preparation of a shorter term (five year) Economic Developmentthat region. In 2006, the City of The Dalles contracted with Winterbrook Planning and ECONorthwest, a land use economics consulting firm, to prepare an updated Economic Opportunities Analysis (EOA) consistent with the requirements of statewide planning Goal 9 and the Goal 9 administrative rule (OAR 660-009 as revised in December 2005). The 201 IEOA is included as a Background Document in Volume II of The Dalles CLUP.

The EOA includes a 20-year forecast of employment for The Dalles. It provides technical information that will help articulate the City's economic development policy and determine whether the City has an

adequate inventory of industrial sites within its urban growth boundary (UGB) to accommodate employment growth over the 20-year planning period. The 201 I EOA reports industries that have shown recent growth and business activity in Oregon—and which may locate or expand in The Dalles.

The EOA also identifies locational characteristics that will help determine the types of businesses most likely to locate in The Dalles during the 20-year planning period:

- The presence and expected growth of the Columbia Gorge Regional Airport could help The Dalles attract businesses engaged in the manufacture and service of aircraft, avionics, and related equipment.
- The Dalles' semi-rural setting, access to 1-84 and other modes of transportation, and workforce availability make The Dalles attractive to businesses in manufacturing. Examples include high—tech electronics, food processing, industrial equipment, recreational equipment, and other specialty manufacturing.
- Access to transportation, including the access to 1-84, the railroad, barges, and the airport, makes The Dalles attractive to businesses in the warehousing and transportation sector. Large warehouse facilities that serve large areas appear to favor more central settings, such as the Willamette Valley. The Dalles is more likely to attract more modest facilities that serve a smaller geographic region or that specialize in fewer goods.
- The Dalles' attractive semi-rural setting and quality of life could make it a location for professional, scientific and technical services, which are attracted to areas with high quality of life. Examples include software design, engineering, and research.
- The Dalles' setting within the Columbia River Gorge, access to a variety of outdoor recreation, and the growing presence of viniculture make The Dalles attractive to tourists.

  Industries that serve tourists, such as food services and accommodations, are likely to grow if tourism increases.
- The comparatively low cost and high availability of electricity, water, and high speed internet connection (via the Q-life fiber optic loop) could make The Dalles attractive to businesses engaged in specialty manufacturing or technology related businesses
- The Dalles is the largest city in the Gorge, and it will continue to serve as a regional center for retail, services, and government.
- As a regional center for retail shopping, The Dalles will experience demand for development of big-box and mid-sized retail stores, primarily for Grocery, General Merchandise, and Home Improvement stores. The Dalles will continue to be the location for regional institutions such as the Mid-Columbia Medical Center, the Columbia Gorge Community College, Wasco County Courthouse, and other government offices.

The 2011 EOA identified potential growth industries for The Dalles as follows.

- Retail and Services. The State's forecast for nonfarm employment forecast for 2004 to 2014 projects that more than half of employment growth in Region 9, which includes Wasco County, will be in Retail and Services. As a regional center for retail and services, The Dalles may attract the following industries:
  - The Dalles may be attractive to big box and mid-sized retail The Dalles may have growth in small and specialty retail shops and offices for business, professional, and health care services as population increases.
  - The Dalles' setting within the Columbia River Gorge, access to a variety of outdoor recreation, and the growing presence of viniculture make The Dalles attractive to tourists.

- Industries that serve tourists, such as food services and accommodations, are likely to grow if tourism increases.
- The Dalles' may be attractive for firms engaged in professional, scientific and technical services, such as software design, engineering, and research.
- Government. The State's forecast for nonfarm employment forecast for 2004 to 20 I 4 projects that growth in government will account for about one third of employment growth in Region 9, including Wasco County. The Dalles may see employment growth in government for the following reasons:
  - The Dalles will continue to be the location for regional institutions such as the Columbia Gorge Community College, Wasco County Courthouse, and other government offices.
  - The Dalles will have growth in local government as population increases. Assuming that
    families with young children locate in The Dalles, growth in local government is likely to
    be dominated by education.
- Industrial. The State's forecast for non-farm employment forecast for 2004 to 2014 projects that growth in industrial sectors will account for the smallest portion of employment growth in Region 9, which includes Wasco County. The Dalles bas comparative advantages, such as location and access to transportation, that may contribute to the growth in employment in the following industries:
  - The Dalles should be attractive for firms engaged in a range of specialty manufacturing, including aircraft, high-tech electronics, food processing, industrial equipment, and recreational equipment.
  - The Dalles should also be attractive for firms engaged in warehousing and distribution.
     The Dalles is more likely to attract more modest facilities that serve a smaller geographic region or that specialize in fewer goods.
  - The Dalles may be attractive to industries that need large amounts of electricity from stable sources.

Table 9-1 shows a summary of vacant and partially redevelopable commercial and Industrial employment lands within The Dalles' UGB. In 2020, The Dalles had an estimated 261 acres of vacant and partially vacant land designated for industrial and other employment uses. Of these, about 253 acres were vacant - 171 acres designated for industrial uses and 70 acres designated for commercial uses. A large portion of the vacant industrial zoned land is under one private owner – Google, LLC – comprising of nearly three-quarters of the available industrial vacant land supply.

The table shows that The Dalles has a total of about 109 acres of vacant land, including 79 acres of vacant industrial land and about 30 acres of vacant commercial land.

Table 9-1 shows that The Dalles bas an estimated 350 gross acres of potentially redevelopable land, including:

- 129 acres of redevelopable commercial land;
- 221 acres of redevelopable industrial land (almost entirely on the Northwest Aluminum site);
- 19 acres of land designated for mixed commercial and residential use, which could be redeveloped for commercial uses.

-Table 9-1. Summary of Buildable Commercial and Industrial Land in The Dalles UGB, 2006 Gross & Net Developable Acres of Employment Land

Commercial and Industrial	
Vacant	89.04
Commercial Vacant	28.87
Industrial Vacant	60.17
Potentially Redevelpable	341.5
Commercial Redevelopable	<del>75.88</del>
Industrial Redevelopable	<del>265.62</del>
Mixed Use	18.81
<del>Total</del>	449.35

Source: The City of The Dalles, 2006

Employment	Partially Vac	ant Land	Vacant Land		Total Buildable	
Zone <sup>12</sup>	Gross	Net	Gross	Net	Land	
СВС	3	1	3	2	3	
CG	3	1	22	18	19	
си	1	0	48	38	38	
CR	1	0	28	22	22	
I (subtotal)	6	3	201	171	175	
Google Sites	0	0	150	127	127	
Other Sites	6	3	51	44	47	
Total	15	7	304	253	261	

Since this employment lands inventory was completed, potential wetlands have been discovered that may have the effect of reducing the supply of suitable commercial and industrial land within The Dalles UGB. The City is committed to completing a local wetlands inventory (LWI) over the next several years to determine more accurately the supply of suitable employment land with The Dalles UGB. If the supply of suitable employment land in The Dalles EOA, the City will take steps to ensure an adequate supply of suitable employment land, including possible UGB amendments.

Table 9-2 shows demand for employment land in The Dalles UGB by land use type for the 2006–2026 period. The results show that The Dalles will need 278 gross acres of land for employment within its UGB for the 2006–2026 period.land demand forecast to estimate the demand for employment land. Table 9-2 shows land demand under three employment growth scenarios.

Table 9-2. Estimated Demand for Employment Land in The Dalles, 2006-2026 The Dalles Land Demand Forecast (2018-2038)

Land Use	Growth	EmpGrowth	EmpGrowth	Emp per	Land	
<del>Type</del>		No Land	with Land	Net Acre	Demand	
		Demand	Demand			
<del>2006-2026</del>					Net Acres	Gross Acres
Retail and	2,196	<del>220</del>	<del>1,976</del>	18	<del>110</del>	<del>129</del>
Services						
<b>Industrial</b>	<del>950</del>	<del>95</del>	<del>855</del>	10	<del>86</del>	<del>101</del>

Government	541	54	487	12	41	48
<del>Total</del>	<del>3,687</del>	<del>369</del>	<del>3,318</del>		<del>236</del>	<del>278</del>

Source: ECONorthwest. Winterbrook.

	Employment Land	New Employment	Sq.Ft./ Employee	Total SF Needed	Floor Area Ratio*	Gross Acres Needed	Net Buildable Acres
01	Industrial	672	750	503,967	0.15	81.7	69.4
Scenario	Office	350	250	87,530	0.30	7.1	5.7
5	Retail	235	350	82,166	0.25	6.1	4.9
Š	Accomodation/Food	351	300	105,263	0.50	3.9	3.1
	Institutional	1,057	750	792,795	0.30	64.5	51.6
	Total	2,665		1,571,722		163.3	134.7

	Employment Land	New	Sq.Ft./	Total SF			Net Buildable
	Linployment Land	Employment	Employee	Needed	Ratio*	Needed	Acres
0.2	Industrial	929	750	697,042	0.15	113.0	96.0
Scenario	Office	459	250	114,711	0.30	9.3	7.5
8	Retail	180	350	63,077	0.25	4.7	3.8
S	Accomodation/Food	576	300	172,883	0.50	6.4	5.2
	Institutional	1,182	750	886,259	0.30	72.1	57.6
	Total	3,326		1,933,973		205.5	170.0

	Employment Land	New	Sq.Ft./	Total SF	Floor Area	<b>Gross Acres</b>	Net Buildable
	Employment Land	Employment	Employee	Needed	Ratio*	Needed	Acres
m	Industrial	985	750	739,090	0.15	119.8	101.8
·š	Office	468	250	116,963	0.30	9.5	7.6
Scenario	Retail	418	350	146,228	0.25	10.9	8.7
S	Accomodation/Food	418	300	125,459	0.50	4.7	3.7
	Institutional	1,186	750	889,446	0.30	72.3	57.9
	Total	3,475		2,017,186		217.2	179.7

<sup>\*</sup>Floor Area Ratio (FAR) is the ratio of total usable building area relative to the total area of the site. It allows a consideration of the entire floor area of a building as opposed to its footprint.

Source: OED QCEW and Bridge ED

Table 9-3 estimates distribution of future employers by size and site needs. The analysis does not distinguish between industrial and other employment types; it is likely that many larger employers (>50 employees) will generally want industrial sites.

The Dalles will need four sites of 6 to 35 acres in size during the 2006-2026 period. While the city will also need a lot of smaller sites, this need can be met by smaller firms that co-locate in office buildings or on retail sites, or locate in industrial parks. Thus, a few of the larger sites in the inventory will be divided to meet identified needs for smaller sites.

Table 9-3. Estimated Distribution of Future Employers by Size and Site Needs, The Dalles, 2006-2026

Number of	Est# of	New	Sites	Site Size	Avg Site	Net Acres	Gross
<b>Employees</b>	<del>Firms</del>	<del>Emp</del>	Needed	Range	Acres	Needed	Acres
					<del>(net)</del>		Needed
<del>0 to 9</del>	<del>155</del>	697	104	<del><lac< del=""></lac<></del>	0.5	47	<del>55</del>
<del>10 to 24</del>	<del>49</del>	829	33	0.5 to 2.5	1.5	<del>49</del>	<del>57</del>
25 to 49	<del>17</del>	630	12	1 to 5	3.1	38	44
<del>50 to 99</del>	5	<del>365</del>	4	3to 10	6.3	<del>25</del>	<del>30</del>
100 or more	4	<del>796</del>	4	6 to 35	20.3	<del>81</del>	<del>95</del>
<del>Total</del>	<del>229</del>	3317	<del>157</del>			<del>240</del>	<del>282</del>

Source: estimates by ECONorthwest

In 2006, The Dalles had about 449 acres of vacant and redevelopable land designated for industrial and other employment uses. Of these, about 89 acres were vacant—60 acres designated for industrial uses and 29 acres designated for commercial uses. The demand analysis above concluded that The Dalles needs 282 acres for the 2006-2026 period.

Table 9-43 compares identified site needs with available sites through 2026-2038 period. The results suggest that The Dalles has a surplus of acreage available for industrial and other uses. For the 2006-2026 period, the City will need a considerable number of smaller sites, and will need to use some of its larger sites to meet the small site deficit. Finally, the City has an identified need for a regional commercial center with access to I-84, a neighborhood commercial node to serve planned residential growth, and a business park to meet employment needs through 2026. The regional commercial center need was met through the Wal-Mart rezoning in 2007-08. Most of the employment demand is needed for industrial employment, requiring approximately 69 to 101 acres depending on the scenario. Based on the land inventory, the City can accommodate that demand within the planning horizon with a supply of approximately 175 net acres of buildable land zoned for industrial uses. The need for commercial employment land is lower, with approximately 65 to 78 acres of needed land. The buildable land inventory shows an estimated supply of 86 acres of buildable land to meet the forecasted demand.

Table 9-43. Comparison of site needs and site supply, The Dalles UGB, 2006-2026Land Demand Acreage and Buildable Land Inventory Comparison Summary

Site Size	Average	Sites	Net Acres	Supply:	Supply:	Needed	Needed
Range	Site Size	Needed	Needed	Sites	Net Acres	Sites	Acres
						Surplus	Surplus
						<del>(def)</del>	<del>(def)</del>
<10	1	153	<del>159</del>	18	74	(135)	(84)
>10	<del>20</del>	4	81	10	<del>210</del>	6	129
Non-site					49		49
Total		157	240	28	334		94

Employment Zone <sup>13</sup>	Estimated Net Land Demand (acres)	Net Buildable Land (acres)	Surplus/ Deficit (acres)		
Commercial	65 – 78	86	8 – 21		
Industrial	69 – 101	175	74 – 106		
Total	134 - 179	261	82 – 127		

In addition to estimating the overall employment land need, the EOA assesses the need for sites of different sizes to meet typical industrial employment needs of target industries. The EOA identifies a need for both smaller sites (2-5 acres) and larger sites (12-18 acres). The following table summarizes the number of vacant or partially vacant sites in these and other size categories. As summarized, the City has buildable sites available in all categories; nine of which would meet the smaller site size and one – currently under Google, LLC ownership – that would meet the larger site size

Table 9-4 Industrial Site Size Category Summary, Industrial Zones

	0-2 acres	2-5 acres	5-12 acres	12-18 acres	18+ acres
Partially Vacant					
Number of Sites	7	0	0	0	0
Acres	3	0	0	0	0
Vacant					
Number of Sites	24	9	1	1*	3*
Acres	13	27	9	12	141
Total Number of Sites	31	9	2	1	3
Total Acres	16	27	19	12	141

The 2006 EOA has several implications for the City of The Dalles. Following are the key implications:

- The City has an overall surplus of employment land. Considering regional development trends and state and city policies concerning economic development, the City should maintain an adequate number of large sites within its existing industrial land base to accommodate future employment growth.
- Topographic constraints in areas adjacent to the UGB limit the number of large industrial sites that the City could possibly expand into. The City is committed to a long term redevelopment strategy for existing industrial areas. The Dallesport Industrial Park is not a viable long term industrial strategy for The Dalles because it is in another state and distant from housing and services.
- The City should amend its zoning regulations to restrict commercial uses in relatively scarce industrial areas.
- The City will also establish a new business park designation that could accommodate office uses as well as certain light manufacturing uses and a master planned setting.
- The City will continue to emphasize the historic downtown area as the government, specialized retail, office and tourist center.

In order to capitalize on long-range economic and employment shifts, The Dalles will need to maximize or improve the efficiency of its existing supply of land for commercial uses within the UGB. Similar conversions of Port industrial lands along the riverfront can produce a mixed use area to accommodate a slightly different market, including freeway commercial and recreational users. Smaller gains are provided through the use of Neighborhood Centers to allow residential and neighborhood commercial uses to develop near focal intersections in town. Finally, The Dalles has voiced a desire to accommodate reasonable home business opportunities that can provide an affordable start-up location for emerging businesses. [MH10]

### Economic Development Action Plan (2019 – 2024)

<u>In addition, the EOA included preparation of a shorter-term (five-year) Economic Development Action</u>
Plan that is based on the evaluation of regional industry competitive advantages, corresponding workforce

skills, and local barriers and opportunities for growth. This information was supplemented by the input of 30 regional economic development stakeholders representing tourism organizations, business owners, government officials, and real estate professionals across the region.

The Action Plan is based on an evaluation of regional industry competitive advantages, corresponding workforce skills, and local barriers and opportunities for growth. It identifies the following overall goals and objectives which are described further in the "Implementation Actions" section of this chapter.

- Goal 1: Expand the Existing Industry Base
  - Objective 1.1: Identify an Economic Development Champion
  - Objective 1.2: Engage with Industry Clusters and Define Needs
  - o Objective 1.3: Make Employment Areas Desired by Industry Clusters Shovel Ready
  - Objective 1.4: Enhance the Startup Ecosystem
- Goal 2: Grow and Attract Talen
  - Objective 2.1: Build Diverse Types of Housing
  - Objective 2.2: Prepare Youth for Economic Opportunity
  - Objective 2.3: Attract Talen
- Goal 3: Create Please
  - Objective 3.1: Complete and Implement the Downtown Plan
  - o Objective 3.2: Celebrate the Dalles
  - o Objective 3.3: Support Local Retailers and Expand the Market
  - o Objective 3.4: Promote the Gorge and Enhance Access to Outdoors

## Findings and Conclusions [MH11]

This plan recognizes that local policy also has an effect on the type and distribution of employment. In summary, the primary findings and conclusions are:

- The Dalles is well positioned to benefit from an increase in service, retail and tourism activity through the Columbia Gorge Discovery Center, The Dalles Riverfront Park and Trail, Google clusters, area sporting activities, and historic points of interest.
- New commercial development and retail leakage from Washington state will help strengthen The Dalles as the retailing center of the Mid-Columbia Region. The Columbia Gorge Community College and the Mid-Columbia Medical Center make The Dalles the health care and educational center for the region, and are important work force training centers.
- Within The Dalles UGB, approximately 450 commercial and industrial acres are suitable for employment purposes, including potentially redevelopable land at the Northwest Aluminum site and elsewhere. Incentives such as job creation credits, the enterprise zone, and others should continue to be emphasized for industrial land development, and the creation and retention of family wage jobs. Since this employment lands inventory was completed, potential wetlands have been discovered that may have the effect of reducing the supply of suitable commercial and industrial land within The Dalles UGB. The City is committed to completing a local wetlands inventory (LWD over the next several years to determine more accurately the supply of suitable employment land with The Dalles UGB. If the supply of suitable employment land falls below the 20 year need as identified in The Dalles EOA, the City will take steps to ensure an adequate supply of suitable employment land, including possible UGB amendments.
- The Dalles holds a substantial asset in its serviced industrial property within the existing UGB. This asset should be held for its long-term value to the economy.

- The Dalles has strong broadband and electrical power infrastructure provided through noncarbon emitting hydro-power that can be promoted to encourage continued business investment.
- The Columbia Gorge Regional Airport Business Park jointly owned by The Dalles and Klickitat County can serve anticipated growth in the manufacturing sectors.
- The Columbia Gorge Science Technology Engineering and Math (STEM) Hub is a relatively new organization providing specialized education. The Maker Space in The Dalles Library has played a large role for investment and collaboration with local high-tech industry leaders.
- The Pendleton UAS Range (PUR) located 125 miles east of The Dalles is one of seven FAA permitted unmanned aircraft system (UAS) facilities in the Country and represents a potential opportunities for The Dalles to partner with or promote the City to help grow the UAS industry.
- The Columbia Gorge National Scenic Area (NSA) a unique federal designation to protect the scenic, cultural, recreational, and natural resources of the Gorge limits population and employment growth outside of designated Urban Areas. Expansion of the Urban Area is a time-intensive process requiring extensive technical analysis and public involvement, which necessitates the need to utilize existing land efficiently.
- The rate of employment growth in The Dalles is expected to grow faster than Wasco County due to the City's urban services such as a hospital, community college, and regional services.
- The EOA developed three alternate employment forecasts, resulting in a range of potential growth scenarios. The scenarios are based on the Oregon Employment Department regional forecasts, The Dalles recent employment growth rates, and if Wasco County were to experience higher employment to population ratios and The Dalles were to capture a greater share of overall employment in the County. The employment forecasts indicate employment growth to include between 2,665 to 3,475 new employees through the year 2038 and a need for between 134 to 180 developable acres of land.
- Increasing the management, business, science, and arts sectors, as well as increasing
  educational attainment levels will contribute to increased and sustainable economic activity.
- To maximize local talent growth, The Dalles should identify and focus on the following businesses: advanced manufacturing, high technology, agriculture, and health care.
- In aggregate, the City has enough land within its UGB to accommodate projected 20-year employment needs.
- There is a lesser supply of properties that are more traditionally available for development in the short term because some sites are owned by companies that acquired properties for development but do not have immediate plans to develop them and do not plan to sell or lease these properties.
- A significant percentage of industrial land are owned and planned for future use and development by Google, leaving just under 50 acres of industrial land available to other uses.

# **Economic Development Goals**

- Provide family wage employment opportunities for The Dalles citizens.
- Diversify the economic base of the community.
- Increase the tax base needed to provide an adequate level of community services for The Dalles citizens.
- Encourage the growth of existing employers and attract new employers to The Dalles that complement the existing business community.

- Implement the objectives and activities of the Columbia Gateway/Downtown Urban Renewal Plan, enhancing opportunities for the improvement and redevelopment of business, civic, cultural, and residential uses in the area.
- Utilize Port District lands for job creation, and development of the tax base in The Dalles.
- Provide for tourism-related employment as an important part of the effort to diversify The Dalles' economy.
- Provide employment opportunities, environments, and choices which are a vital part of a high quality of life in The Dalles.
- Support the maintenance and enhancement of The Dalles Commercial Historic District.
- Encourage redevelopment and adaptive reuse of commercial space downtown as an alternative to commercial sprawl.
- Support The Columbia Gorge Regional Airport located in Dallesport, Washington, in its growth and contribution to the local economy.
- Develop strategies to provide adequate infrastructure to accelerate and support employment growth, with a focus on available employment areas.

#### Goal 9 Policies

- 1. Encourage the siting and growth of employers which pay family wages as identified in The Dalles Economic Opportunities Analysis (EOA). Promote and support diversification of The Dalles' economic base focusing on growth of family wage jobs. [C"D12]
- 2. To the extent possible, designate within the existing UGB suitable land with site size and locational characteristics required by targeted employment as set forth in the 2010 Economic Opportunities Analysis (EOA).
- 3. Identify industrial sites that are immediately available and serviceable for industrial development consistent with the Goal 9 rule. Request Oregon Economic and Community Development Department (OECDD) certification for "shovel ready" industrial sites pursuant to Executive Order 03-02.
- 4.3. Coordinate with property owners to retain large commercial and industrial sites identified in the EOA for their intended commercial and industrial uses through zoning and master planning.
- Actively support redevelopment efforts for under-utilized commercial and industrial sites within The Dalles UGB, recognizing that the Northwest Aluminum site provides the large industrial sites required by targeted employers during the 20-year planning period. [C"D13]
- Protect large Northwest Aluminum redevelopment sites for their intended industrial uses as identified in the EOA as set forth in Table 9-4.[C"D14]
- 7.5. Commercial and service uses in the City's industrial zones should be limited to small-scale retail and service uses that cater primarily to local area employees and customers and support surrounding businesses.
- 8.6. Plan for and make <u>prudent adequate</u> public investments to meet the <u>existing and</u> future demands of industrial, commercial, and residential growth in The Dalles.
- 9.7. Encourage investment in The Dalles Central Business District, and support project activities in the Columbia Gateway/Downtown Urban Renewal Plan.
- 8. Encourage tourism-related services as an element in the diversification of the community's economy.
- Support growth of businesses that create destinations that create destinations and experiences for residents of The Dalles and visitors. [C"D15]

- 10. Encourage the <u>continued</u> development of the Mid-Columbia Medical Center and other health services as an important resource to the economic base of The Dalles, and as an important element in extending the perimeter of The Dalles' trade area.
- Support and encourage the Columbia Gorge Community College in providing workforce development and training to meet the needs of new and existing businesses in The Dalles.
- 12. Maintain The Dalles position as a primary agribusiness trade center by encouraging the growth of those businesses providing agricultural supplies and services, and those processing and marketing agricultural products.
- 13. Support the forest products industry as an element of the economy.
- 14. Encourage the start-up and growth of small to medium sized businesses providing family wage jobs. Develop reasonable standards to allow home business start-ups.
- 15. Encourage siting of new industries in The Dalles, and encourage existing industries to maintain high environmental standards.
- 16. Reserve industrial zones for industrial uses and uses compatible with industry.
- 17. Review and revise administrative policies and procedures to streamline the planning process, and reduce delays in obtaining development approvals.
- 18. Coordinate economic planning and development with industrial development at Dallesport.
- 19. Encourage educational, cultural, social and employment opportunities to enhance the quality of life in The Dalles for all age and income groups.
- 20. Plan <u>for and implement</u> appealing streetscapes that encourage personal interaction, accommodate public gatherings, and enhance the experience of shoppers and workers.
- 21. Encourage cooperation between public and private sectors to support economic growth.
- <u>Make prudent investments in The Columbia Gorge Regional Airport as needed to accommodate airport development.</u>
- Pursue development of higher employment densities in areas with planned or existing facilities, utilities, and transportation infrastructure. [C"D17]
- Establish streamlined permitting processes that allow for business expansions and modifications without undergoing the same level of review as new development. [C"D18]
- Ensure The Dalles has the services and amenities necessary to attract workers and provide the services they need, such as medical services, child care services, educational training opportunities, public transportation, retail and restaurants, and other necessary amenities. [C"D19]
- 26. Support and encourage infill and redevelopment, especially in existing commercial areas, as a way to use land and infrastructure more efficiently. C"D20]
- 22.27. Facilitate and support business incubators and other methods to assist start-up businesses

# Goal 9 Implementation Measures

- 1. Central Business District/Downtown Area (Designated Central Business Commercial on the Land Use Plan Map):
  - Undertake activities which will create or strengthen linkages among the Downtown, the Columbia Riverfront, and the East and West Gateway areas.
  - Work with local business to redevelop the Sunshine Flour Mill property and East Gateway streetscape project. [C"D21]
  - Improve the visual appearance of streets in the Downtown Area by encouraging amenities such as street trees and street furniture when public and private development and redevelopment is undertaken.
  - Provide an adequate amount of properly located off-street parking. [C"D22]

- Conserve historically significant places and properties, and aid in the rehabilitation of buildings and properties, particularly in the Downtown Historic District.
- Consider and minimize the aesthetic impact of utility locations when new development or redevelopment occurs.
- Construct or improve water, sewer, and storm drain systems as needed.
- 2. West 6th Gateway Area (Designated General Commercial on the Land Use Plan Map):
  - Provide for highway commercial developments in areas along the West 6th corridor where this is the predominant land use.
  - Improve the visual appearance by encouraging amenities such as street trees and street furniture when public and private development and redevelopment is undertaken.
  - Construct or improve water, sewer and storm drain systems as needed.
  - Ensure that future improvements and land use changes in the area provide adequate sound, light and visual buffers to adjacent residential areas.
  - Reserve areas along East and West Second Street for commercial/industrial mixed zoning.
  - Reserve land in the northern portion of the Northwest Aluminum site for needed commercial development.
- 3. The Dalles Industrial Area (Industrial areas shall be identified on the Land Use Plan Map for industrial uses):
  - Provide for industrial development located with good access to 1-84, arterial streets and rail facilities.
  - Encourage master planned redevelopment of the Northwest Aluminum site that retains larger parcel sizes identified in the EOA for targeted industries.
  - Locate industrial areas generally north of the 1-84/Union Pacific Railroad corridor.
  - Construct or improve water, sewer, streets, and storm drain systems as needed.
- 4. Service/Recreation Areas (Designated Recreational Commercial on the Land Use Plan Map):
  - Provide for mixed use business and service commercial areas in locations with good access to I-84, Columbia River access, and proximity to recreation and/or visitor attractions.
  - Allowed uses include retail, service and office uses related to nearby industrial areas, and commercial uses serving the traveling public such as "hotels, restaurants, conference centers and recreation facilities. Allow light industrial uses which are compatible with commercial and recreational uses.
  - Ensure site planning which protects and enhances the significant environmental areas located along the Columbia River and related streams and creeks.
  - Prepare zoning and development standards for the service/recreation areas.
  - Construct or improve water, sewer, street, and storm drain systems as needed.
- 5. Planned Developments (located in Commercial Areas)
  - Planned development shall be located within areas designated Residential and Commercial on the Comprehensive Plan map. Such developments are intended to allow greater flexibility and creativity in construction, lay out, and use.

Planned developments for commercial uses shall be a minimum of 10 acres; development for residential uses shall be a minimum of 1 acre.

### 1. Expand the Existing Industry Base

- Collaborate with MCEDD and other stakeholders to coordinate activities.
- Engage with existing organizations to determine barriers to address at the City and to foster collaboration.
- Align downtown urban renewal plan and visioning with the Economic Development
   Action Plan
- Prepare an inventory of sites and buildings that clearly define and highlight the infrastructure and inventive assets within the City.
- Promote a proactive permitting process and culture.
- Promote the Columbia Gorge Regional Airport Business Park
- Invest and promote maker space collaborations.
- Support, sponsor, and promote startup collaboration networking events in downtown.
- Encourage master planned redevelopment of the Northwest Aluminum site that retains larger parcel sizes for targeted industries.

#### 2. Grow and Attract Talent

- Encourage affordable and diverse housing types for a variety of residents.
- Encourage new higher-end market rate housing development for high-wage workforce.
- Enhance youth access to Science, Technology, Engineering, and Math (STEM) related occupations.
- Develop a consistent message for business to attract workers.

#### 3. Create Place

- Determine and permit the necessary public infrastructure to encourage the desired private investment in conjunction with the project.
- Enhance the visual appearance in the Downtown Area.
- Define and promote a vision for The Dalles
- Attract new retailers
- Enhance and promote the bike trail network surrounding The Dalles
- Work with stakeholders such as Main Street, Chamber of Commerce, tourism organization, Northern Wasco County Park and Recreation District, and others to enhance promotion of the Gorge
- <u>Conserve historically significant places and properties, and aid in the rehabilitation of buildings and properties, particularly in the Downtown Historic District.</u>

Actions	2019	2020	2021	Year	Lead Org/ Staff	City Staff Support	Partners	Resource Required	Deliverable	
GOAL 1: EXPAND THE EXISTING					Stair	зиррогт	i di tileis	Resource Required	Deliverable	
Objective 1.1 Identify an Economic Development										
Outcome: Identified actions are impleme		Champ	<i>,</i>							
A. Hire staff person to implement Action Plan	X				Community Development Director (CDD)	City Manager Office	None	Budget for one FTE	<ul> <li>Approval for staff position. 2Q 2020</li> <li>Post position and recruit. 3Q 2020</li> <li>Position filled. 1Q 2021</li> </ul>	
B. Collaborate with MCEDD and other stakeholders to review Action Plan and coordinate activities			X	X	NEW FTE	Community Development Director (CDD)	MCEDD, CGCC, Port Wasco County EDC, SBDC, Chamber	Staff time	<ul> <li>Create list of targeted companies within industry clusters to visit. 30 2021</li> <li>10 meetings a year (generally 1 per month). Annually</li> <li>Document barriers/opportunities and quotes from CEO (for marketing purposes) in a database. Annually</li> <li>Review Action Plan outcomes with report to Council. 4Q each year</li> </ul>	
<b>Objective 1.2 Engage with Industry Cluste</b>	ers and	Define	Needs							
Outcome: Understand where to best inve	est time	and res	sources	to sup	port businesses	S				
A. Engage with existing organizations to determine barriers to address at city and foster collaboration		X	X	X	NEW FTE	Community Development Director (CDD)	CGCC, Gorge Tech Alliance (GTA), Gorge Works, Chamber, STEM Hub, K-12, SBDC, Port	Staff time	<ul> <li>Attend partner meetings and foster collaboration. Annually</li> <li>Determine how city can support and promote CGCC development of test kitchen and certificate program. 4Q 2020.</li> </ul>	
B. Collaborate with GTA and MCEDD to foster alignment and industry promotion of Pendleton and Warm Springs UAS facilities		X	X	X	NEW FTE	Community Development Director (CDD)	MCEDD, UAS Ranges, GTA, Business Oregon	Staff time	<ul> <li>Meet with Pendleton UAS to foster relationship and understanding of UAS assets to better understand UAS industry opportunities.         Annually     </li> <li>Align information with Action 1.3.B. Annually</li> </ul>	
C. Align downtown urban renewal plan and visioning with ED Action Plan		X	X		Community Development Director (CDD)	NEW FTE	Utility Providers, Public Works, Urban Renewal, Main Street	Staff time	<ul> <li>Align company needs and interests with downtown projects. 3Q 2020</li> <li>Outline a list of necessary public investments to foster private investment that addresses businesses' needs. 2Q 2021</li> </ul>	
Objective 1.3 Make Employment Areas D			stry Clu	sters S	hovel Ready					
Outcome: Foster regional growth of indu	istry clu	sters	T							
A. Prepare a land supply analysis in alignment with EOA requirements	X	X			Community Development Director (CDD)	NEW FTE	Port, MCEDD, Business Oregon, Wasco County Planning Director	\$25,000 (unless grant secured)	<ul><li>Secure grant to fund project. 3Q 2019</li><li>Complete supply analysis. 2Q 2020</li></ul>	
B. Prepare an inventory of sites and buildings that clearly define and highlight the infrastructure and incentive assets within the city			X	X	NEW FTE	Community Development Director (CDD)	MCEDD, Business Oregon, Public Works, Utility Providers, Port, Airport Business Park	Staff time	<ul> <li>Identify underutilized industrial properties that can be redeveloped at higher densities. 4Q 2020</li> <li>Based on information derived in 1.1.B, document where certain industry wants to expand. 1Q 2021</li> <li>Determine if local improvement districts (LID) are desired to help secure grants that will finance any necessary infrastructure improvement to make sites "shovel ready" 1Q 2021</li> <li>Develop a list of sites and buildings that corresponds with industry desires and incentive opportunities. 1Q 2021</li> <li>Maintain and update list. Annually</li> </ul>	

# EXHIBIT C

C. Promote a proactive permitting process and culture	X	X	X	Community Development Director (CDD)	Public Works, Planning, City Manager, NEW FTE	Public Works, County Building/Fire, Planning	Staff time	<ul> <li>Create a "SWAT team" of key staff from each partner to collaborate on site or building development needs. Share intent of ED Strategy and Action Plan. 1Q 2021</li> <li>Meet quarterly to discuss infrastructure investments or proactively address barriers. Annually</li> <li>SWAT team convened for immediate opportunities. Annually.</li> </ul>
D. Actively promote Columbia Gorge Regional Airport Business Park, which is within an Opportunity Zone.		X	X	Airport Manager	NEW FTE	Pendleton UAS, GTA	Staff time and \$15,000 for marketing materials	<ul> <li>Based on meetings with industry clusters, determine potential users/tenants. 1Q 2021</li> <li>Prepare marketing materials with available sites, lease rates, OZ opportunity for businesses and recent siting of Sage Tech by 4Q 2021.</li> <li>Meet with Portland industrial developers and brokers by 1Q 2022.</li> <li>Collaborate with Pendleton UAS to inform companies testing at site of location opportunities at the Business Park to grow the regional UAS cluster. Annually</li> </ul>
Objective 1.4 Enhance the Startup Ecosystem								
Outcome: Foster regional growth of industry clu	ısters							
A. Continue to invest in and promote maker space collaboration	X	X	X	NEW FTE	Library/Makers Space	STEM HUB, GTA, K-12 School District, MCEDD	Staff time. Urban renewal allocation.	<ul> <li>If it does not exist, create a Maker Space stakeholder group to determine alignment and foster initiatives. 4Q 2020</li> <li>Work with Maker Space to determine if local crafter space is appropriate in downtown. 1Q 2021</li> </ul>
B. Support, sponsor and promote startup collaboration networking events downtown	X	X	X	NEW FTE	Library/Makers Space	Chamber, GTA, SBDC, MCEDD	Staff time	<ul> <li>Determine why Pub Talks are no longer happening. 4Q 2020.</li> <li>If Pub Talks or Pitch events desired, determine who will lead. 2Q 2021</li> <li>City revisits home business license/permit process to encourage flex space and opportunity for entrepreneurs. 1Q 2021</li> <li>Determine how Latino population can be best engaged in start-up activities. 2Q 2021</li> <li>Leverage MCEDD's micro-loan program to support start-ups and if appropriate for city to help seed. 4Q 2021</li> </ul>

<b>GOAL 2: GROW AND ATTRACT</b>	TALE	ENT	<u>,                                    </u>						
				Year	Lead Org/	City Staff			
Actions	2019	2020	2021	4&5	Staff	Support	External Partners	Resource Required	Deliverable
Objective 2.1: Build Diverse Types of House	sing								
Outcome: Helps attract and retain talent									
A. Encourage affordable and diverse housing									City consider if it will reduce or defer SDC's or permit fees to
types for a variety of residents.					Community				encourage affordable housing. Q1 2021
	Χ	X			Development	Planning	CGCC	Staff time	Continue to support CGCC Campus student housing development
					Director (CDD)				<ul> <li>with proactive permitting process. Q3 2022</li> <li>Allow for various types and sizes of housing through updated flexible</li> </ul>
					(CDD)				zoning code. Ongoing
B. Encourage new higher-end market rate									<ul> <li>Identify opportunities for market rate apartment projects downtown.</li> </ul>
housing development for high-wage					Community	N I			2Q 2020
workforce. This will help prevent home		X	X		Development	NEW FTE Urban	Brokers, Developers, Hospital	Staff time. Urban	Continue to collaborate with developers through public-private
owners from "buying down" and balance			\ \ \		Director	Renewal	brokers, Developers, Flospital	renewal allocation.	partnerships to build apts. Ongoing
the affordable housing supply.					(CDD)				Determine available residential sites for high-income workforce. 4Q
Objective 2.2: Business Venth for Francis	a O::	<b>-</b>							2020
Objective 2.2: Prepare Youth for Economi Outcome: Builds the local long-term work									
A. Enhance youth access to Science,	Clorce	pipeiiiie							Support and promote the Gorge Works program that streamlines the
Technology, Engineering and Math									internship process for business and industry. 2Q 2020
(STEM) related occupations.						Community	STEM Hub, Chamber, GTA,		Work with STEM Hub to potentially track enrollment and completion
(0.2.1) (0.4.6.4 0.6.4 0.1.5)		X	X	Χ	NEW FTE	Development Director	MCEDD, K-12 School District	Staff time	in Career Technical Education (CTE) and other programs by industry
						(CDD)	WCLDD, K 12 School District		cluster to ensure alignment with high-demand sectors. Determine
						(== -)			gaps and how to resolve. (Potential grant opportunity through
D. Dramata a CTEM cultura across the									<ul> <li>Oregon Community Foundation). 2Q 2021</li> <li>Support North Wasco School District actions to improve facilities that</li> </ul>
B. Promote a STEM culture across the						Community			will foster STEM education. Ongoing
community			X	X	NEW FTE	Development	STEM Hub, Chamber, Main	Staff time. Business	Sponsor and promote events such as a new The Dalles STEM Fair
						Director	Street, GTA	sponsorships	focused on maker space (Hood River STEM Fair is focused on
						(CDD)			robotics). 1 Q 2021
Objective 2.3: Attract Talent									
Outcome: Helps existing industry clusters	grow	in the s	hort-te	rm		I			
A. Attract talent to meet immediate needs for									Create a Task Force (including CGCC) of diverse local residents that
talent.						Community			are the demographic make-up of the target audience. 1Q 2022
				Χ	NEW FTE	Development Director	CGCC, GTA, Chamber, MCEDD	Staff time	Task Force develops strategy for messaging, events and local engagement to attract desired group. 4Q 2022
						(CDD)			Promote campaign with The Dalles High School and CGCC alumni
						(== -)			database or utilizing social media tools. 1Q 2023
B. Develop a consistent message for business						Community			Work with local employers and partners to build a talent attraction
to attract workers.				X	NEW FTE	Development	CGCC, GTA, Chamber, MCEDD,	Staff time. \$20,000 for	website for the entire region. This will help them with their recruiting
						Director	Hospital, Workforce Board	website development.	efforts, while also providing economic development marketing for the
						(CDD)			region. 1Q 2022

GOAL 3: CREATE PLACE									
OFFICE STORES				Year	Lead Org/	City Staff			
Actions	2019	2020	2021	4&5	Staff	Support	External Partners	Resource Required	Deliverable
Objective 3.1: Complete and Implement the	ne Dowr	ntown l	Plan						
Outcome: Attracts amenities such as recre	eation se	ervices,	, retail,	and re	staurants that	t helps retain t	alent		
A. Consider applying for a federal Environment Protection Agency (EPA) brownfield grant to supplement the existing state grant. The EPA grant is a more substantial amount of funding that goes beyond environmental assessments. It will also pay for market analyses for retail, housing and office uses, proposed development site layouts and proforma analysis, as well as infrastructure analysis to foster private investment interest.	X	X	X		Community Development Director (CDD)	NEW FTE	Urban Renewal, County, Port, Main Street, MCEDD	Staff time. (No match required.)	<ul> <li>Work with engineering firm to prepare grant application. 3Q 2019</li> <li>Identify additional properties for clean up. 4Q 2020</li> <li>Identify infrastructure needs and solutions. 4Q 2021</li> </ul>
B. Determine and permit the necessary public infrastructure to encourage the desired private investment in conjunction with the project. (Do not build the infrastructure without private investment commitment.)			X	X	Community Development Director (CDD)	Public Works	Main Street, Utility providers	Staff time	<ul> <li>Prepare a list of public infrastructure projects and costs that are required with new private investment. 4Q 2021</li> <li>Allocate urban renewal budget. 1Q 2022</li> <li>Construct infrastructure in conjunction with private investment as an incentive. Ongoing</li> </ul>
C. Align city policies with downtown plan and ED Strategy.		X			Community Development Director (CDD)	NEW FTE	CGCC, Main Street, Chamber	Staff time	<ul> <li>Allow for small niche manufacturing for food production and manufacturing. Q4 2020</li> <li>Continue a storefront improvement program for strategic downtown areas. Q4 2020</li> <li>Allow for mobile trucks and align with CC culinary program to help incubate new restaurants. Ongoing</li> </ul>
Objective 3.2: Celebrate The Dalles									
Outcome: Conveys to businesses, and the	ir future	emplo	oyees,	why the	ey should stay	and grow hei	re.		
A. Enhance the image of downtown.	X	X			Community Development Director (CDD)	City Manager Office	Main Street, Chamber, DEQ	Staff time	<ul> <li>Align economic development with beautification committee and private investment. Q4 2019</li> <li>Discuss and derive solutions as to how the AmeriTies facility can mitigate impacts. Q1 2020</li> </ul>
B. Define and promote a vision for The Dalles		X	X		Community Development Director (CDD)	NEW FTE	Main Street, Chamber	Staff time.	<ul> <li>Work with community stakeholders, including the Chamber, to define the unique qualities that the community embraces and is authentic. Use these assets to tell the story and vision of The Dalles. (Investing resources in another brand or tagline is not recommended. Just tell the story, which is much bigger and richer than a tagline.) Q3 2020</li> <li>Utilize and build off the research and recommendations in the City of The Dalles Vision Action Plan completed in May 2011. Ongoing.</li> <li>Work with the Chamber and local industries to promote business stories that exemplify The Dalles vision. Q1 2021</li> </ul>

# EXHIBIT C

Objective 3.3: Support Local Retailers and	Expand	d the M	larket						
Outcome: Increased amount of retail that				munit	у				
A. Cultivate success for existing retailers.	X	X			Community Development Director (CDD)	NEW FTE	Main Street, Chamber, SBDC	Staff time. Consultant. \$20,000	<ul> <li>Build off and collaborate with Chamber's prior work of providing a consultant to retailers. Hire a consultant to educate and train existing retailers on best practices to improve sales. 1Q 2020</li> <li>Support and sponsor events downtown with consistent marketing, promotion and coordination. Ongoing</li> </ul>
B. Attract new retailers.		X	X	X	Community Development Director (CDD)	NEW FTE	Main Street, Chamber, County	Staff time. Consultant \$20,000	<ul> <li>Visit City of Beaverton to understand how they have been successful with their restaurant attraction strategy. 1Q 2020</li> <li>Implement a "pre-lease" program in the city to help new local retailers navigate the permit process. This is a complimentary and informal process that introduces permit review staff to potential business owners and considered space to encourage proactive solutions or identification of costly improvements up front. 2Q 2020</li> <li>Create a retail attraction strategy to recruit new restaurants. 4Q 2020</li> <li>Work with local wineries to consider a downtown storefront/tasting rooms (similar to Walla Walla). Ongoing</li> </ul>
Objective 3.4: Promote the Gorge and Enh									
Outcome: Sets The Dalles apart from other	er Orego	on com	muniti	ies					
A. Enhance and promote the bike trail network surrounding The Dalles	X	X	X	X	NEW FTE	Community Development Director (CDD)	Main Street, Chamber, Wasco County, Travel Oregon, ODOT	Staff time.	<ul> <li>Support and promote events and assets such as Gravel Grinder and Highway 30 Trail connector. Ongoing</li> <li>Work with Columbia Gorge Interagency Public Recreation Action Team to improve and expand trails. Ongoing</li> <li>Complete the Bike Hub project. Q4 2021</li> </ul>
B. Work with stakeholders to enhance promotion of the Gorge		X	Х	X	NEW FTE	Community Development Director (CDD)	Main Street, Chamber, Tourism Organizations, Northern Wasco County Park and Recreation District	Staff time.	<ul> <li>Utilize existing information, as in Ready Set Gorge, to define a comprehensive of list of recreation assets within Gorge for promotion throughout economic development marketing. Q1 2020</li> <li>Utilize for Task 1.3.D, 2.3.B and 3.2.B. Ongoing</li> </ul>

The Dalles Economic Development Action Plan - possible additional actions related to land supply

The Dalles Economic Developme		OII I IUI	P0331	Year	litional actions	leiate			Resource		
Actions	2019	2020	2021	4&5	Lead Org/	Staff	City Staff Support	Partners	Required	Deliverable	Notes
Outcome: Foster regional growth of industry clusters				C,		, , , , , ,		'			
A. Prepare a land supply analysis in alignment with EOA requirements  Continue to work with Google on	х	Х			·	NEW FTE	Port, MCEDD, Business Oregon, Wasco County Planning Director	\$25,000 (unless grant secured)	Secure grant to fund project. 3Q 2019	Complete supply analysis. 2Q 2020 Identify opportunities for more	
planning for future development of their sites			Х	Х	CDD					employment-intensive uses where possible	Assume this is an ongoing process
Address land use appeals and opportunities for future development of Walmart site					CDD					- Resolve land use application permitting status and issues, pending outcome of legal appeal process - Help property owner market site for alternative employment uses	Don't know what the timeline should be for this
Advocate with BPA for more steamlined approach to and flexibility of low-impact forms of development within BPA easement areas (e.g., parking, circulation, etc.)			х	х	CDD		Port, MCEDD			- Initiate discussions with BPA re: challenges of developing properties with easements - Identify potential enhancements to current BPA permitting/approval process	
Work with Port of The Dalles to support development of Port- owned sites			х	x	City Manager		Port, MCEDD, Business Oregon			- Continue to coordinate with Port to identify City actions that can support development - Partner with MCEDD, Port, Business Oregn, realtors, others to respond to inquiries about available development sites	
Continue to monitor and update the City's inventory of buildable employment land				х	CDD		Port, MCEDD, Business Oregon			- Update approximately every three to five years - If the City identifies a deficit of buildable land in future years, pursue strategies to address the deficit, including a possible UGB expansion	